## **HyNet North West**

#### **WORKS PLAN**

#### **HyNet Carbon Dioxide Pipeline DCO**

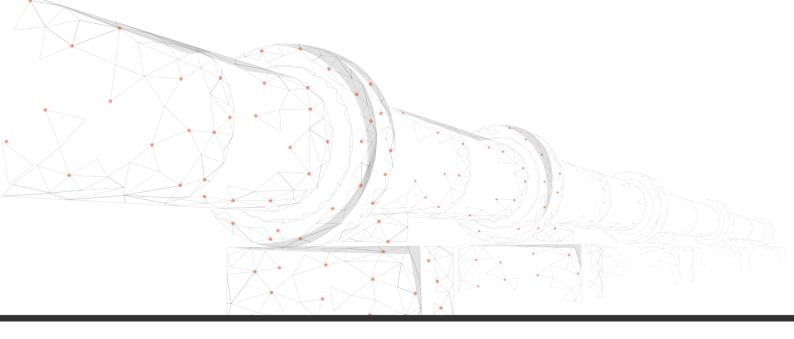
Planning Act 2008

The Infrastructure Planning (Applications: Prescribed Forms and Procedure) Regulations 2009 – Regulations 5(2)(o)

**Document Reference Number D.2.4** 

Applicant: Liverpool Bay CCS Limited

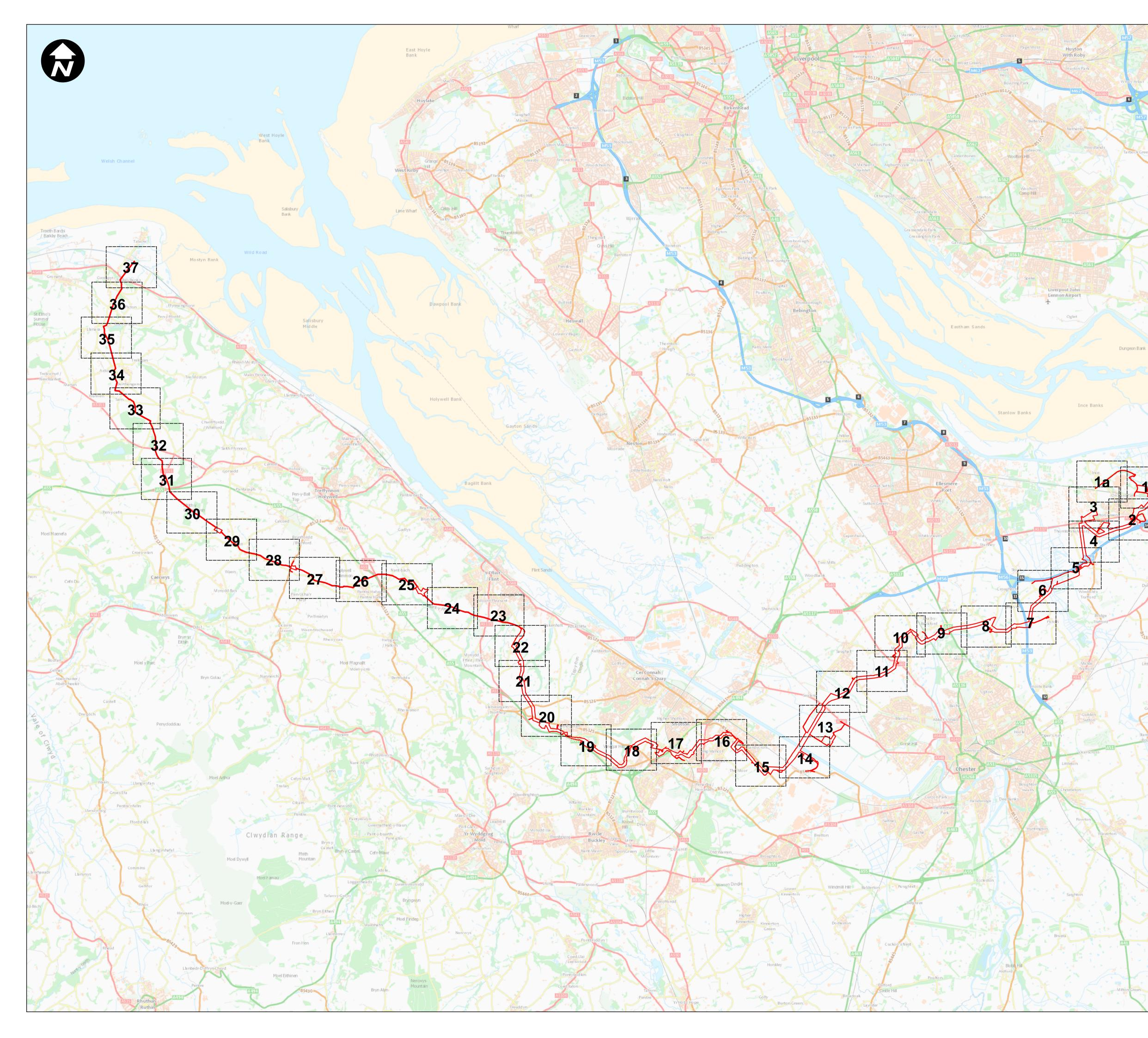
Inspectorate Reference: EN070007

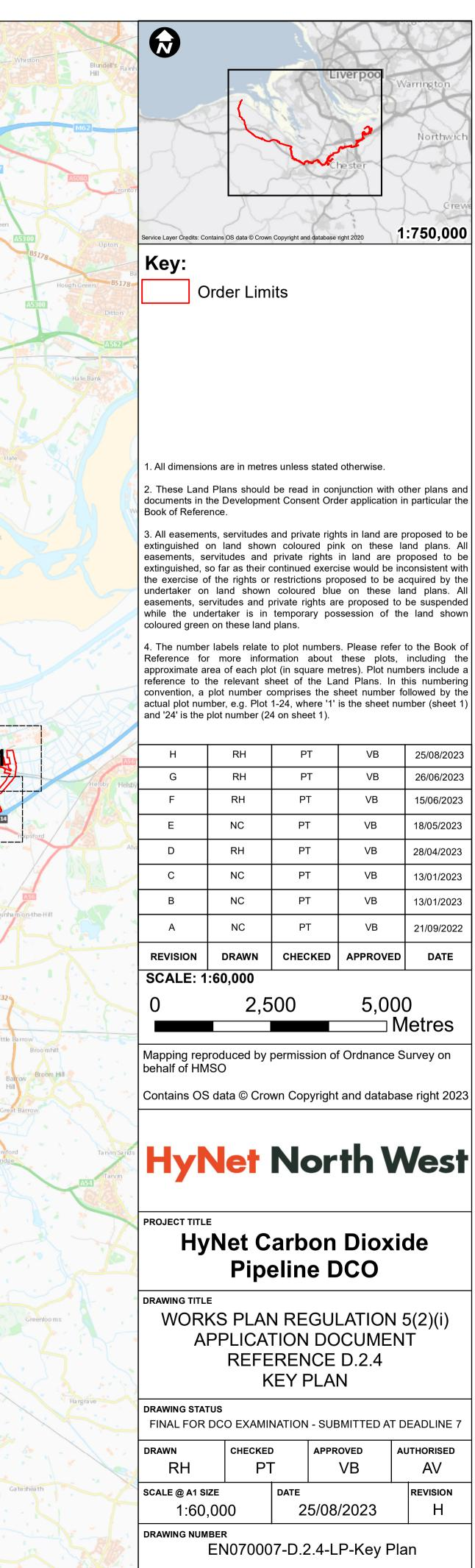


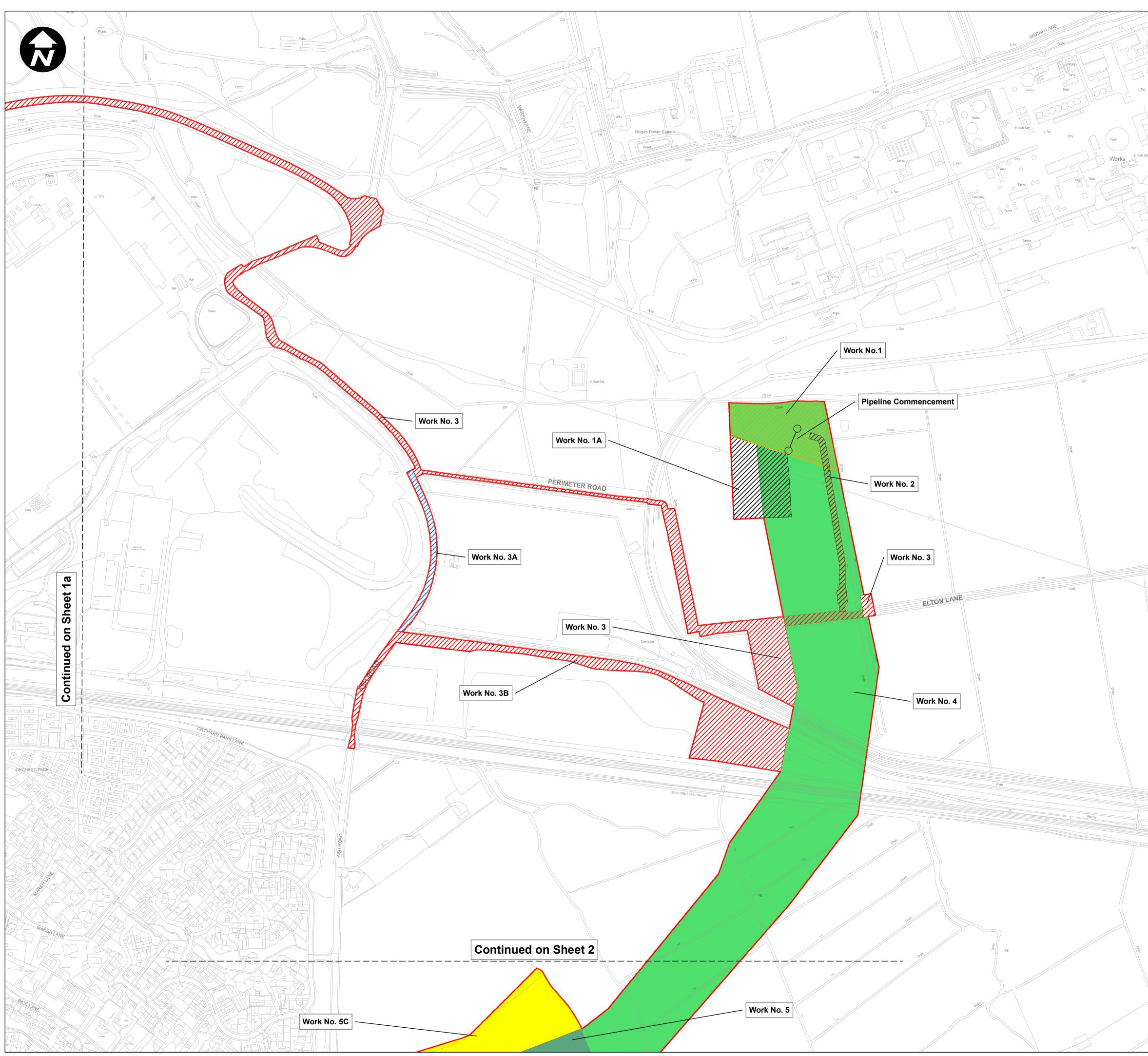
REVISION: H DATE: September 2023 DOCUMENT OWNER: WSP UK Limited PUBLIC

#### **QUALITY CONTROL**

Document Reference		D.2.4					
Documen	t Owner	WSP					
Revision	Date	Comments	Author	Check	Approver		
Α	September 2023	Submission	PT	VB	AV		
В	November 2022	S51	PT	VB	AV		
С	March 2023	Change Request 1	PT	VB	AV		
D	May 2023	Deadline 2	PT	VB	AV		
E	May 2023	Change Request 2	PT	VB	AV		
F	June 2023	Deadline 4	PT	VB	AV		
G	July 2023	Change Request 3	PT	VB	AV		
Н	September 2023	Deadline 7	PT	VB	AV		





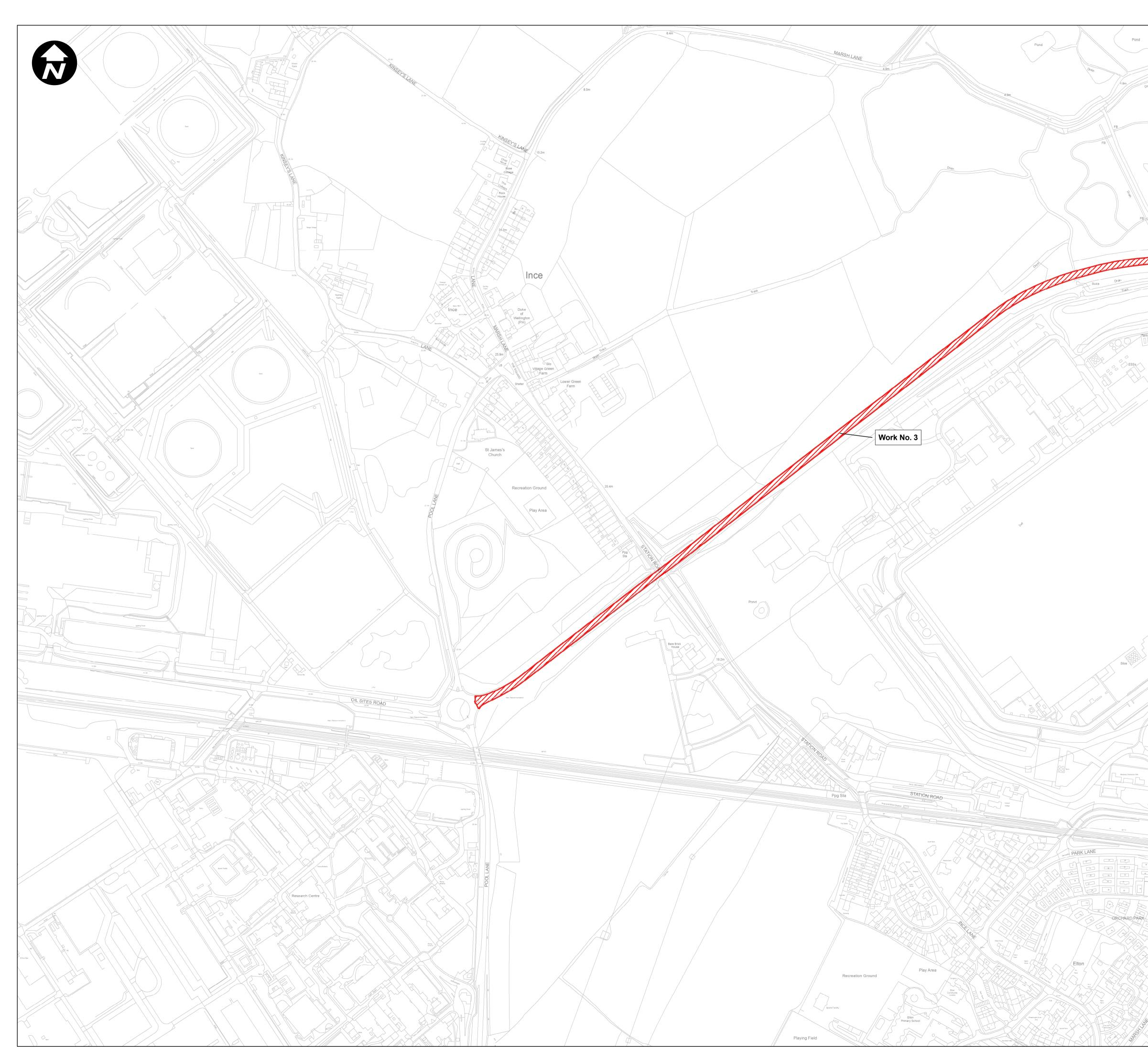


	Work No. 5C - Temporary Working Area				
	н	RH	PT	VB	25/08/2023
	G	RH	PT	VB	26/06/2023
	F	RH	PT	VB	15/06/2023
	E	NC	PT	VB	18/05/2023
	D	RH	PT	VB	28/04/2023
	С	NC	PT	VB	13/01/2023
	В	NC	PT	VB	13/01/2023
	A	NC	PT	VB	21/09/2022
	REVISION	DRAWN	CHECKED	APPROVED	DATE
Prog	behalf of HN Contains OS HJ	ASO S data © Cro Net Net C Pipo	wn Copyright	f Ordnance S t and databas <b>th V</b>	se right 2023
	WORKS PLAN REGULATION 5(2)(j) APPLICATION DOCUMENT REFERENCE D.2.4 SHEET 1				
	FINAL FOR		NATION - SUE	BMITTED AT D	DEADLINE 7
			ROVED A	UTHORISED AV	
	SCALE @ A1 S		DATE		REVISION
Co Const & Wart Boy	1:2,500         25/08/2023         Н           DRAWING NUMBER         EN070007-D.2.4-WP-Sheet 1				

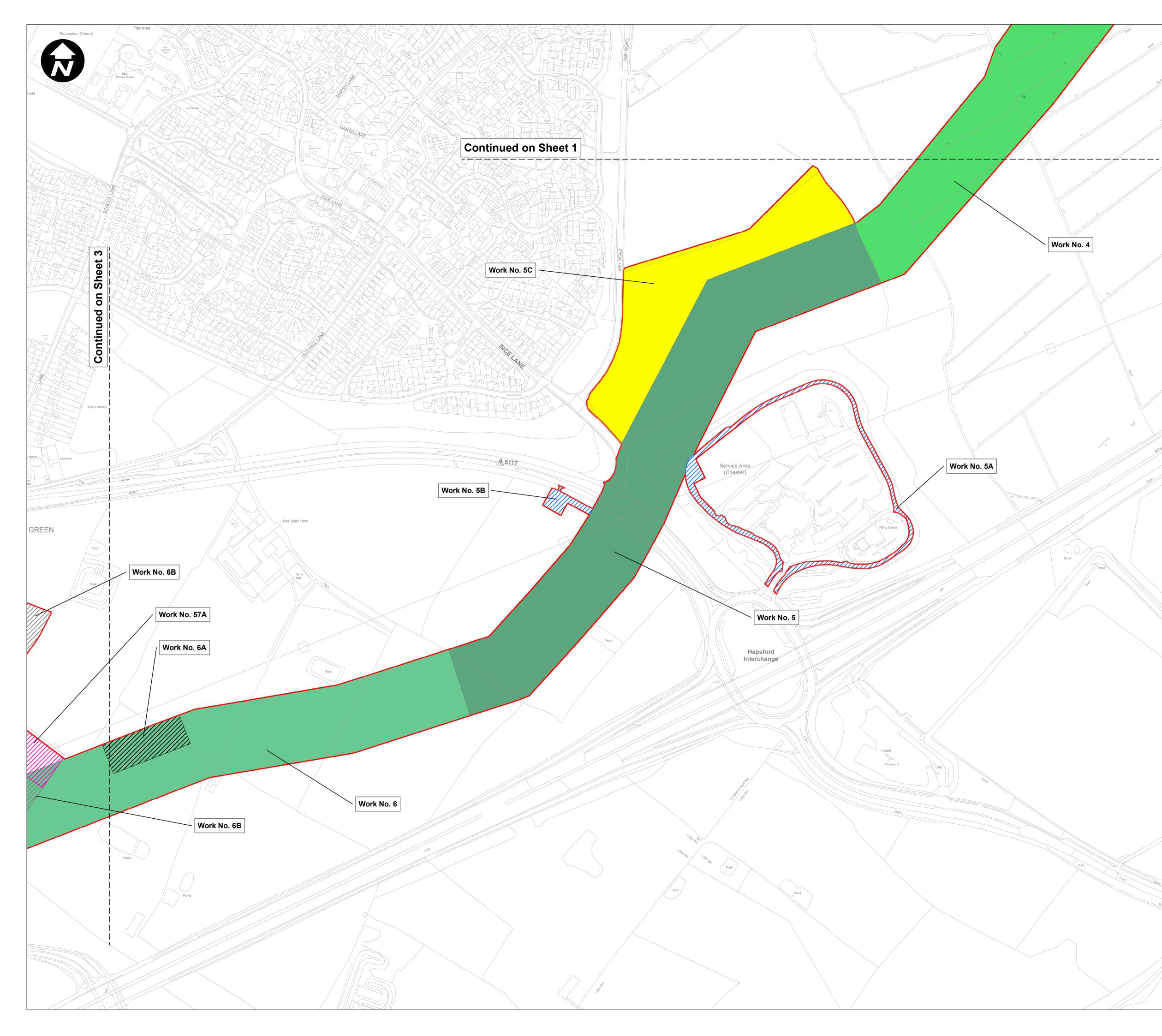
Clwydia Service Layer Credits: Contains OS data © Crown Copyright and database right 2020 1:350,000 Key: Order Limits Work No. 1 - Ince Above Ground Installation Work No. 1A - Temporary Logistics and Construction Compound Work No. 2 - Permanent Access Work No. 3 - Permanent Access Work No. 3A - Temporary Access Work No. 3B - Permanent Access Work No. 4 - Carbon Dioxide Pipeline Works Work No. 5 - Carbon Dioxide Pipeline Works

Ø

El Sub Sta



Pand Pand Pand Pand Pand Pand Pand Pand	statyn A55 Caerwys Service Layer Credits: Crown Copyright and d Key:	Trefymon Folywell Contains OS data © atabase right 2020	The second second	A550 Elle Port A5117 A41 Quay A5116 m A55	+ smere M
Q					
Continued	н	RH	PT	VB	25/08/2023
	G F	RH RH	PT PT	VB VB	26/06/2023 15/06/2023
	E D	NC RH	PT PT	VB VB	18/05/2023
	C D	NC	PT	VB VB	28/04/2023 13/01/2023
	В	NC	PT	VB	13/01/2023
Chy	A	NC	PT	VB	21/09/2022
	REVISION	DRAWN	CHECKED	APPROVED	DATE
	SCALE: 1	:2,500			
Eachroby Distribution Site				200 Me Ordnance S	etres urvey on
			wn Copyright	and databas	e right 2023
			Nor	th V	Vest
	DRAWING TITL	Pipe	eline D		
		PPLICAT REFE			
	DRAWING STAT		NATION - SUE	MITTED AT D	EADLINE 7
	drawn RH scale@a1si 1:2,5			VB	UTHORISED AV REVISION H
		IBER	-D.2.4-WF	P-Sheet 1	a



	APF	APPLICATION DOCUMENT REFERENCE D.2.4 SHEET 2						
	DRAWING STATUS FINAL FOR DC	O EXAMII	NATION	- SUBMITTED A	ΤD	EADLINE 7		
1	DRAWN	CHECKED	)	APPROVED	AUTHORISED			
	RH	PT	Γ	VB		AV		
	SCALE @ A1 SIZE		DATE		-	REVISION		
	1:2,500	)	2	5/08/2023		Н		
	DRAWING NUMBER	2						
	EN	070007	7-D.2	4-WP-Shee	t 2			

DRAWING TITLE
WORKS PLAN REGULATION 5(2)(j)
APPLICATION DOCUMENT
REFERENCE D.2.4
SHEET 2

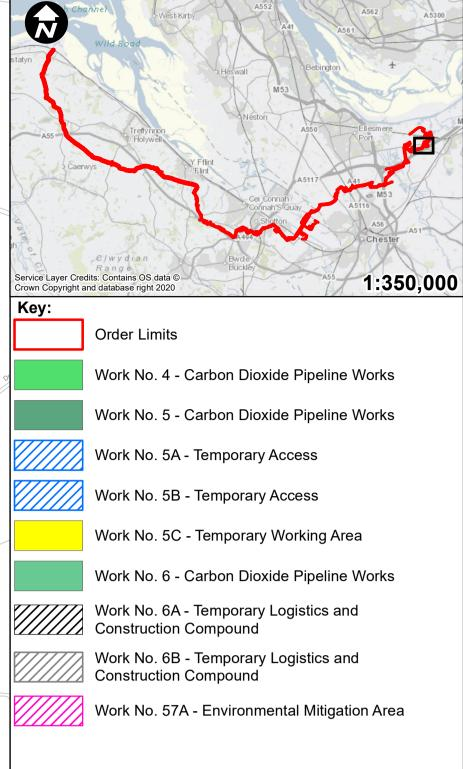
## HyNet Carbon Dioxide Pipeline DCO

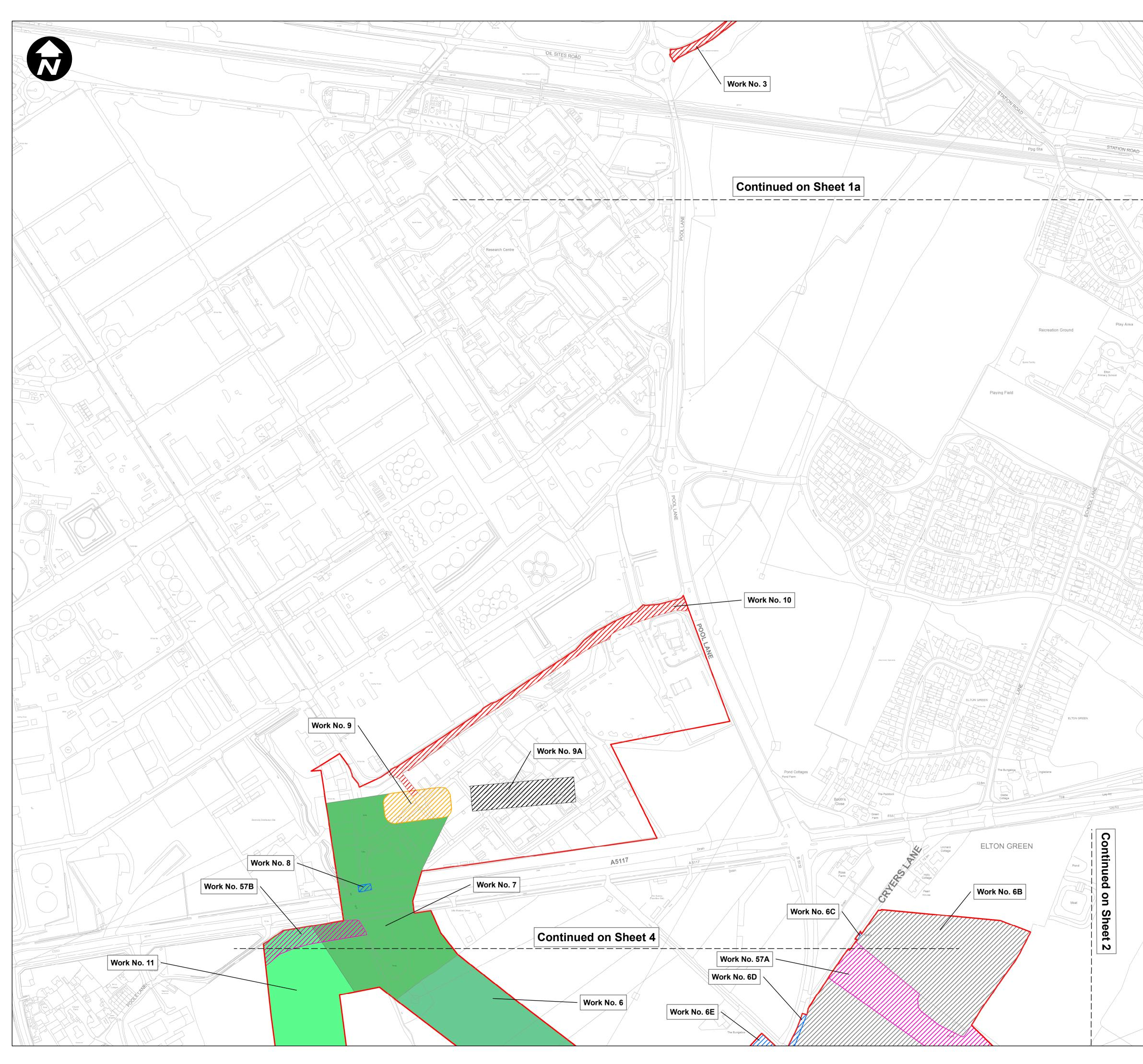
### **HyNet North West** PROJECT TITLE

Contains OS data © Crown Copyright and database right 2023

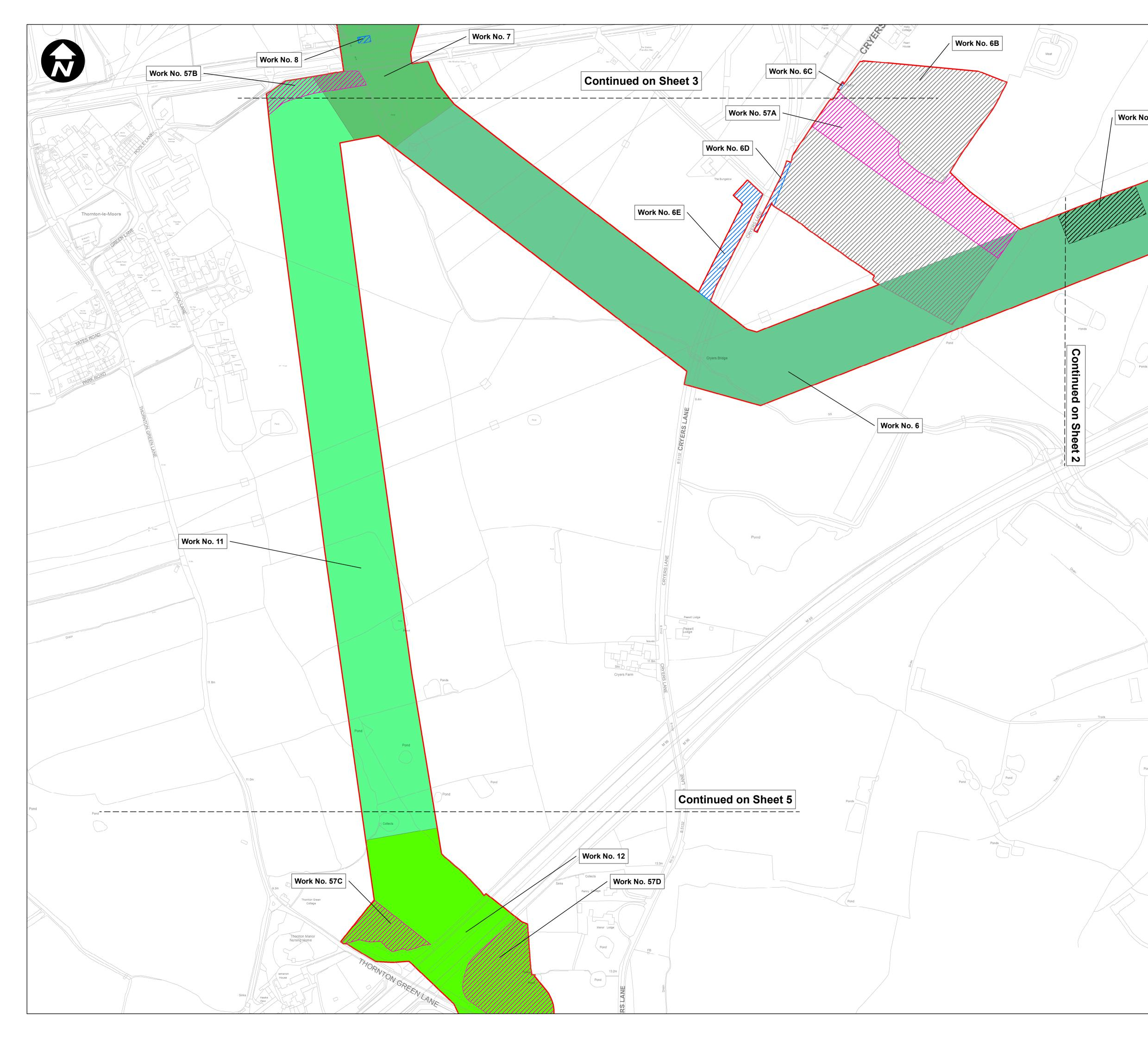
Mapping reproduced by permission of Ordnance Survey on behalf of HMSO

0 50 100 200 Metres					
SCALE:1	:2,500				
REVISION	DRAWN	CHECKED	APPROVED	DATE	
А	NC	РТ	VB	21/09/2022	
В	NC	PT	VB	13/01/2023	
С	NC	PT	VB	13/01/2023	
D	RH	PT	VB	28/04/2023	
E	NC	PT	VB	18/05/2023	
F	RH	PT	VB	15/06/2023	
G	RH	PT	VB	26/06/2023	
н	RH	PT	VB	25/08/2023	

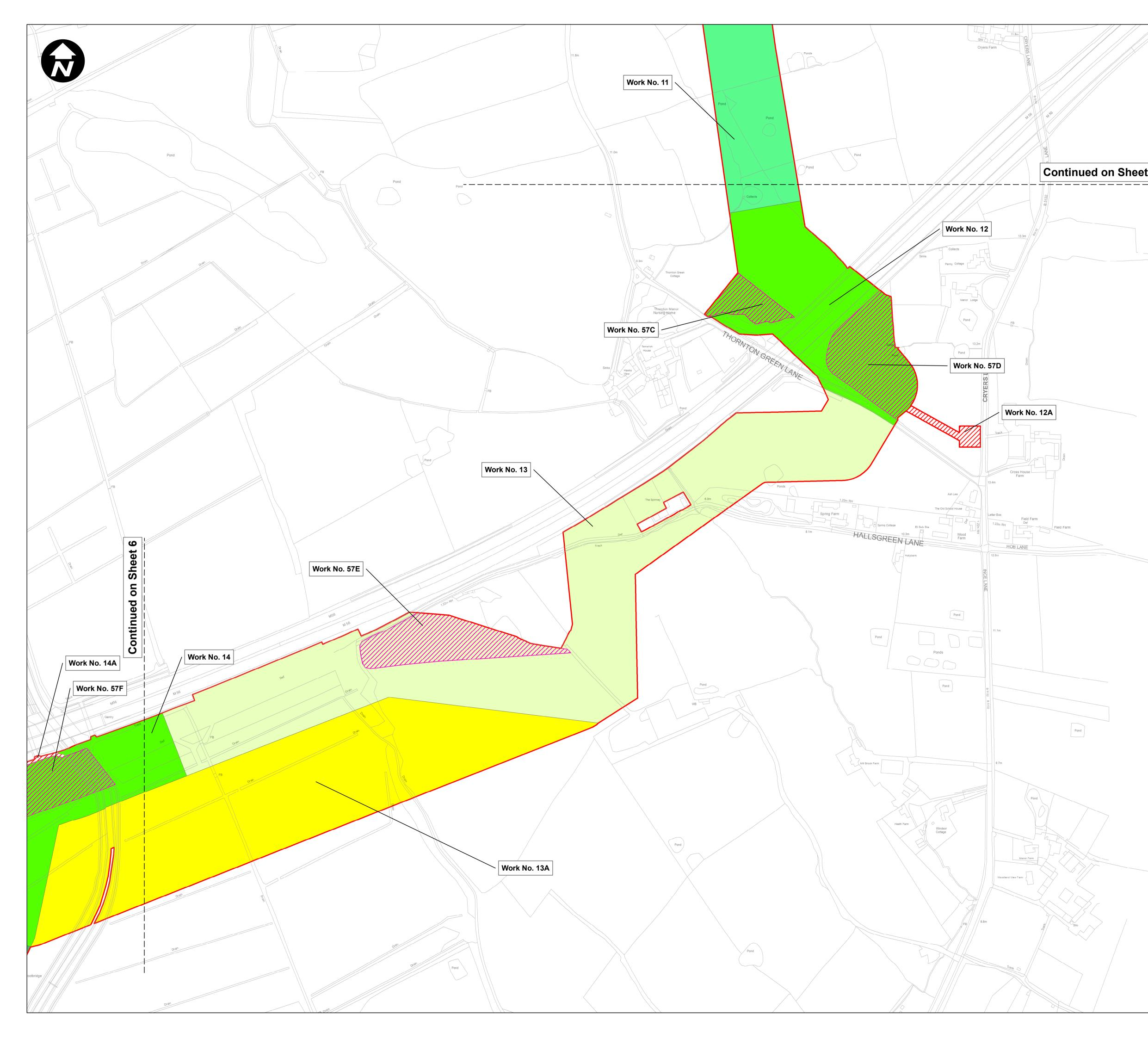




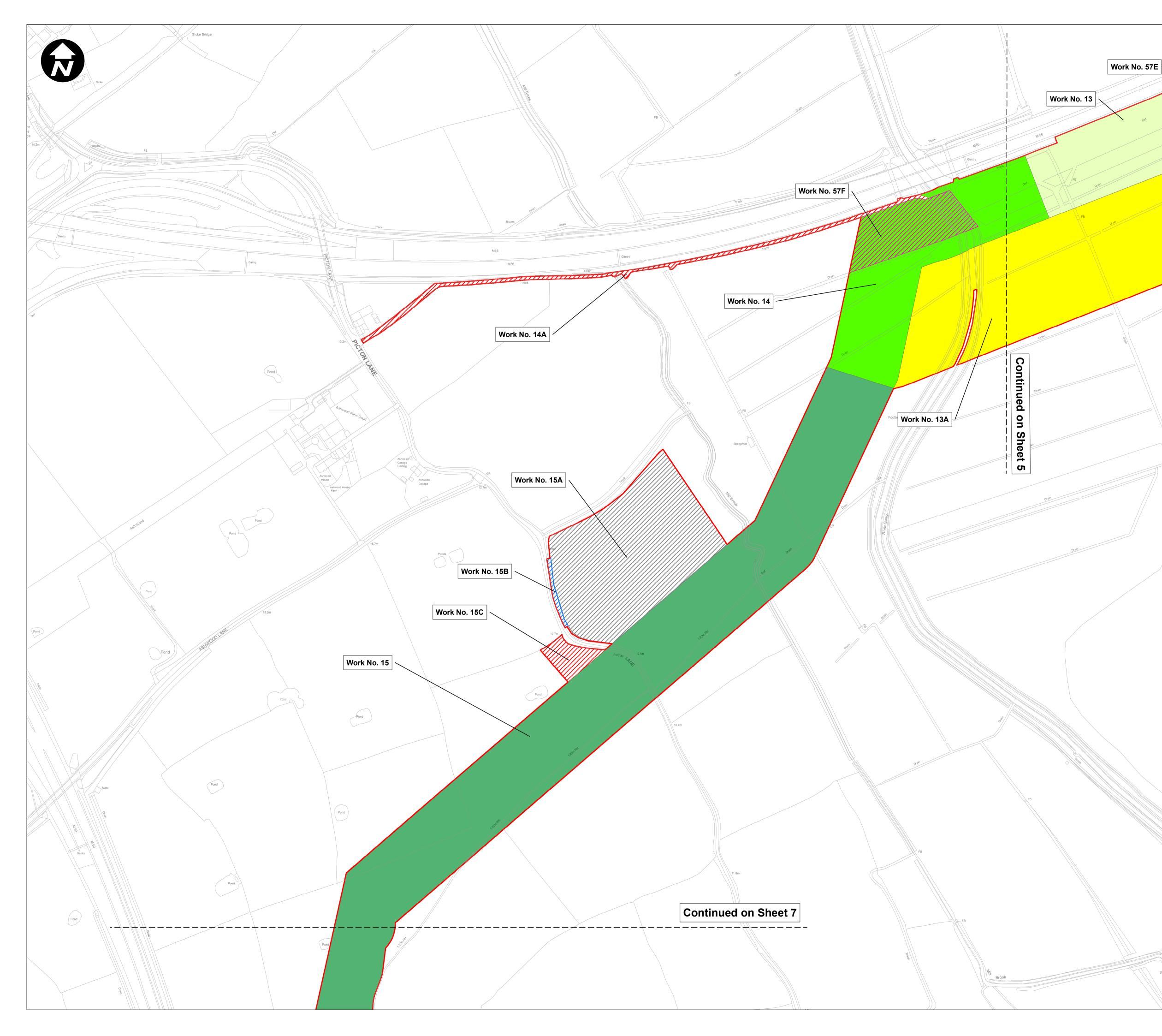
	-				
	h Channe	West Kirb	A552	ASE	52 A5300
	N W	ild Road		A41 A561	1
	statyn	as lex	Heswall	Bebington	+
		and the second	A VIAI	53	frand )
		1 miles	Neston	A	smere
	A55	Treffynnon / Holywell	X Yo	A550 Elle Port	and the second s
	Caerwys		Filint	A5117 A41	
		X	Cei Conn. Connah'S	ah	M53
2		L-117	( Shotto		A56
	100	Jwydian	Bwde/	C C	hester
	Service Layer Credits:	Contains OS data ©	Buckley	A55	:350,000
	Crown Copyright and d	alabase right 2020		A PA	
		Order Limits			
	V	Vork No. 3 - F	ermanent Ac	cess	
	V	Vork No. 6 - C	arbon Dioxid	e Pipeline Wo	orks
		Vork No. 6A - Construction C		ogistics and	
		Vork No. 6B -	•	odistics and	
		Construction C		ogistics and	
		Vork No. 6C -	Temporary A	00000	
	V///// V	- 100 NU. 0U	remporary A	00033	
	v v	Vork No. 6D -	Temporary A	ccess	
			Tomperer 1	00000	
	V////// V	Vork No. 6E -	remporary A	CCESS	
	V	Vork No. 7 - C	arbon Dioxid	e Pipeline Wo	orks
				·	
	j <b>/////</b> V	Vork No. 8 - T	emporary Acc	cess	
	v	Vork No. 9 - S	tanlow Above	e Ground Insta	allation
	×/////				
Tomfaldvillas		Vork No. 9A - Construction C		ogistics and	
			·		
Cammed	////// V	Vork No. 10 -	rermanent A	ccess	
	V	Vork No. 11 -	Carbon Dioxi	de Pipeline W	orks
	V/////	Vork No. 57A	- Environmen	ntal Mitigation	Area
	/////// v	Vork No. 57B	- Environmer	ntal Mitigation	Area
				-	
	H	RH	PT	VB	25/08/2023
	2 G	RH	PT	VB	26/06/2023
	F	RH	PT	VB	15/06/2023
	Е	NC	PT	VB	18/05/2023
	ζ				
	D	RH	PT	VB	28/04/2023
	c	NC	PT	VB	13/01/2023
	ALL B	NC	PT	VB	13/01/2023
	81				
HI THERE I HAVE	A	NC	PT	VB	21/09/2022
	REVISION	DRAWN	CHECKED	APPROVED	DATE
	SCALE: 1	.2 500			
		.2,300			
			•		
and switching	<b>0</b> 5	50 10	0	200	
				Me Me	etres
	Mapping ren	produced by i	permission of	f Ordnance S	urvev on
[]	behalf of HM				
	Containe Of	S data @ Ore-		and databas	e right 2022
		י uata ⊌ Uî0\	wir Copyright	and databas	e ngnt 2023
				_	
The Woodlands Place		Vot	Nor	th V	lect
					1621
	PROJECT TITL	E			
	∣ <b>H</b> v	Net C	arbon	Dioxi	de
			eline D		
Pond		Гір			
	DRAWING TITL	E			
				LATION &	
	A	PPLICA	FION DO	CUMEN	Т
		REFE	RENCE	D.2.4	
Work No. 6A			SHEET 3	3	
Work No. 6	FINAL FOR		NATION - SUF	BMITTED AT D	EADLINF 7
	DRAWN	CHECKED			UTHORISED
	RH	P1	-	VB	AV
	SCALE @ A1 S	IZE	DATE	I	REVISION
	1:2,5	500	25/08	/2023	н
					4
	l E	=NU70007	′-D.2.4-W	P-Sheet 3	5



	Channe W	West Kirb	A552	A41 A501	2 A5300	
	statyn		Heswall	Bebington	+	
	A55	Trefynoon	Neston	A550 Elle Port	smere	
	Caerwys	Holywell	Y Fflint	A5117 A41	E /	
No. 6A	X	8. 38	Cei Conn. Connah'S	ah / Quay A5116	M53	
	and of	Jwydian	Bwde/		A56 A51 hester	
	Service Layer Credits: Crown Copyright and d		Buckley	A55	:350,000	
	Key:	Order Limits				
	v	Vork No. 6 - C	Carbon Dioxid	e Pipeline Wo	orks	
	Work No. 6A - Temporary Logistics and Construction Compound					
	Work No. 6B - Temporary Logistics and Construction Compound					
			Jompound Temporary A	ccess		
			Temporary A			
			Temporary A			
/				e Pipeline Wo	orks	
	Work No. 8 - Temporary Access					
	V	Vork No. 11 -	Carbon Dioxi	de Pipeline W	orks	
Ponds	V	Vork No. 12 -	Carbon Dioxi	de Pipeline W	′orks	
	////// v	Vork No. 57A	- Environmen	tal Mitigation	Area	
	////// v	Vork No. 57B	- Environmer	ital Mitigation	Area	
	////// v	Vork No. 57C	- Environmer	ntal Mitigation	Area	
	////// v	Vork No. 57D	- Environmer	ntal Mitigation	Area	
	н	RH	PT	VB	25/08/2023	
	G F	RH RH	PT PT	VB VB	26/06/2023 15/06/2023	
	E	NC	PT	VB	18/05/2023	
<b>%</b>	D	RH	PT	VB	28/04/2023	
	С	NC	PT	VB	13/01/2023	
Drah	В А	NC NC	РТ  РТ	VB VB	13/01/2023 21/09/2022	
Pond		DRAWN	CHECKED	APPROVED	DATE	
	SCALE: 1			ATTROLED		
	0 5	0 10	0	200		
	05	50 10	U	200 •••••••••••••••••••••••••••••••••••	etres	
			permission of	<sup>F</sup> Ordnance S	urvey on	
Pond	behalf of HM		wn Convright	and databas	e right 2023	
	Hvľ	Net	Nor	th V	lest	
Pond						
			arban	Diavi	do	
	пу		eline C	Dioxi CO	ue	
	DRAWING TITL	-				
Taok [						
	A		RENCE	CUMEN D.2.4	1	
			SHEET 4	-		
	<b>DRAWING STA</b> FINAL FOR		NATION - SUE	MITTED AT D	EADLINE 7	
	DRAWN	CHECKEE			UTHORISED	
	RH	P1		VB		
	scale @ a1 si 1:2,5		date 25/08	/2023	REVISION H	
	DRAWING NUM					
	E	EN070007	7-D.2.4-W	P-Sheet 4	ŀ	



	Channel Channel	/ West Kirb	A552	A41 A561	A5300	
	statyn Wi	ild Road	AN			
	and the second	Der al	Heswall	Bebington	T	
		Treffynnon	Neston	A550 Elles	smere	
	A55 Caerwys	Holywell	Filint	Port		
	Calerwys		Flint Cei Conn	A5117 A41	M53	
			Connah'S	QuayA5116	A56 A51	
		Iwydian	Bwde/ Buckley	C C	hester	
	Service Layer Credits: C Crown Copyright and da	Contains OS data ©	Puckey	A55 1	:350,000	
et 4	Key:	order Limits				
					le alee	
				de Pipeline W		
	W	/ork No. 12 -	Carbon Dioxi	de Pipeline W	/orks	
	M 1	/ork No. 12A	- Permanent	Access		
	N	/ork No. 13 -	Carbon Dioxi	de Pipeline W	/orks	
Pond	N	/ork No. 13A	- Temporary \	Norking Area		
	Work No. 14 - Carbon Dioxide Pipeline Works					
			- Permanent	-		
					larter	
				de Pipeline W		
	M	/ork No. 57C	- Environmer	tal Mitigation	Area	
/	///// w	/ork No. 57D	- Environmer	ntal Mitigation	Area	
	///// v	/ork No. 57E	- Environmen	tal Mitigation	Area	
	///// w	/ork No. 57F	- Environmen	tal Mitigation	Area	
/						
	н	RH	PT	VB	25/08/2023	
	G	RH	PT	VB	26/06/2023	
	F	RH	PT	VB	15/06/2023	
	E	NC	PT	VB	18/05/2023	
	D	RH	PT	VB	28/04/2023	
	С	NC	PT	VB	13/01/2023	
	В	NC	PT	VB	13/01/2023	
	A	NC	PT	VB	21/09/2022	
	REVISION	DRAWN	CHECKED	APPROVED	DATE	
	SCALE: 1	:2,500				
	0 5	50 10	0	200	- <b>t</b>	
					etres	
	Mapping rep behalf of HM		permission of	Ordnance S	urvey on	
	Contains OS	-	vn Copvright	and databas	e riaht 2023	
				+6 \4		
	Hyl	ver			vest	
		=				
			arhon	Dioxi	de	
	•• <b>y</b>		eline D		~~	
	<b></b>					
	DRAWING TITLI		REGU	_ATION {	5(2)(i)	
				CUMEN		
			RENCE			
			SHEET 5	)		
	<b>DRAWING STAT</b> FINAL FOR		NATION - SUF	MITTED AT D	EADLINE 7	
	RH	CHECKED PT		VB	UTHORISED AV	
	SCALE @ A1 SI	ZE	DATE	I	REVISION	
	1:2,5	500	25/08	/2023	Н	
	DRAWING NUM	BER				
	E	EN070007	′-D.2.4-W	P-Sheet 5	5	



	SHEET 6						
	<b>DRAWING STATUS</b> FINAL FOR DCO EXAMINATION - SUBMITTED AT DEADLINE 7						
$\left( \right)$	DRAWN	CHECKE	CHECKED APPROVED AU			JTHORISED	
	RH	PT	Г	VB		AV	
	SCALE @ A1 SIZE		DATE			REVISION	
	1:2,500	)	2	5/08/2023		Н	
	EN	070007	7-D.2	4-WP-Shee	t 6	5	

DRAWING TITLE WORKS PLAN REGULATION 5(2)(j) APPLICATION DOCUMENT REFERENCE D.2.4

## HyNet Carbon Dioxide Pipeline DCO

### **HyNet North West** PROJECT TITLE

Contains OS data © Crown Copyright and database right 2023

Mapping reproduced by permission of Ordnance Survey on behalf of HMSO

G	RH	PT	VB	26/06/2023	
F	RH	PT	VB	15/06/2023	
E	NC	PT	VB	18/05/2023	
D	RH	PT	VB	28/04/2023	
С	NC	PT	VB	13/01/2023	
В	NC	PT	VB	13/01/2023	
А	NC	РТ	VB	21/09/2022	
REVISION	DRAWN	CHECKED	APPROVED	DATE	
SCALE: 1	:2,500				
0 50 100 200					
Metres					

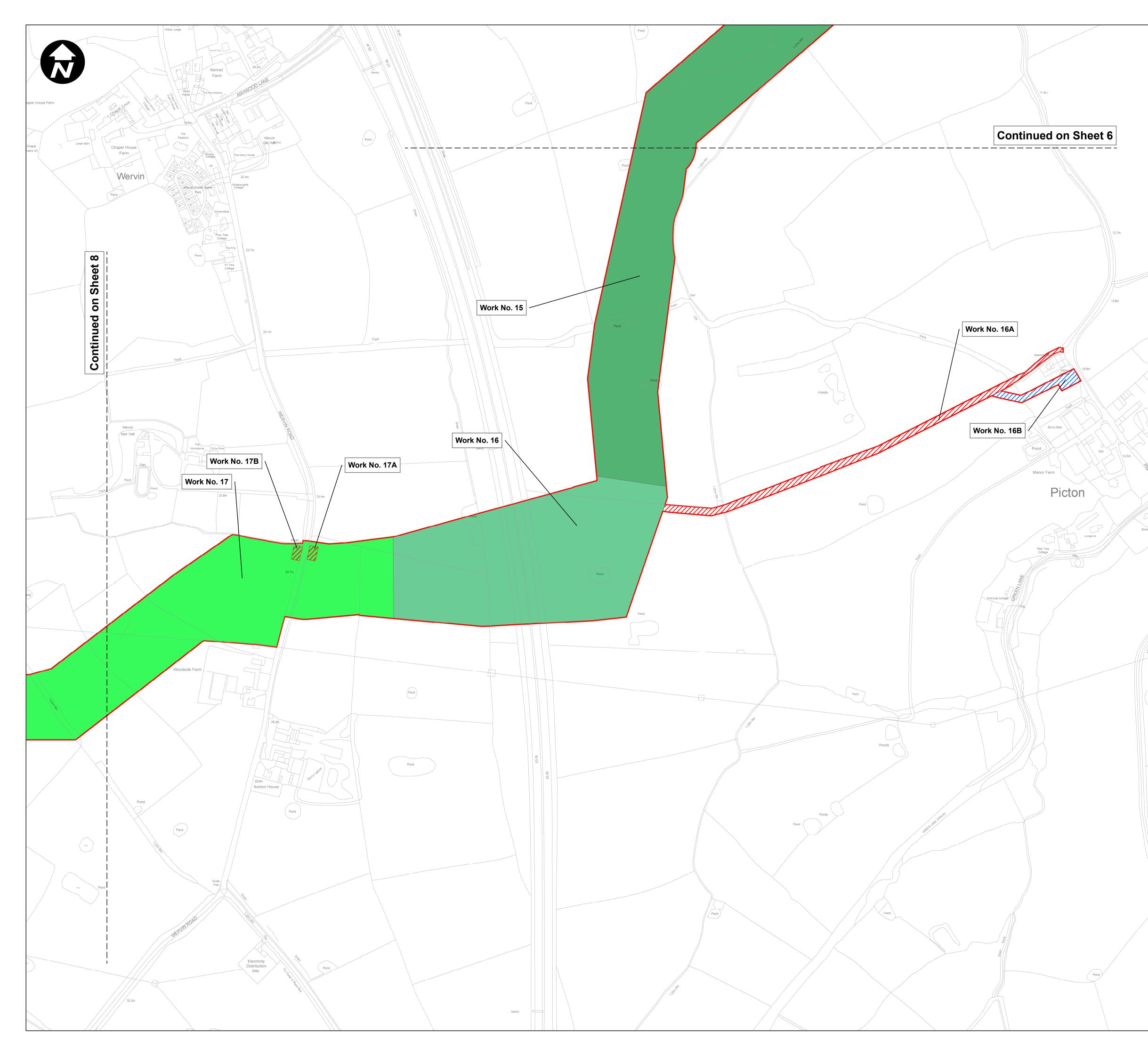
PT

RH

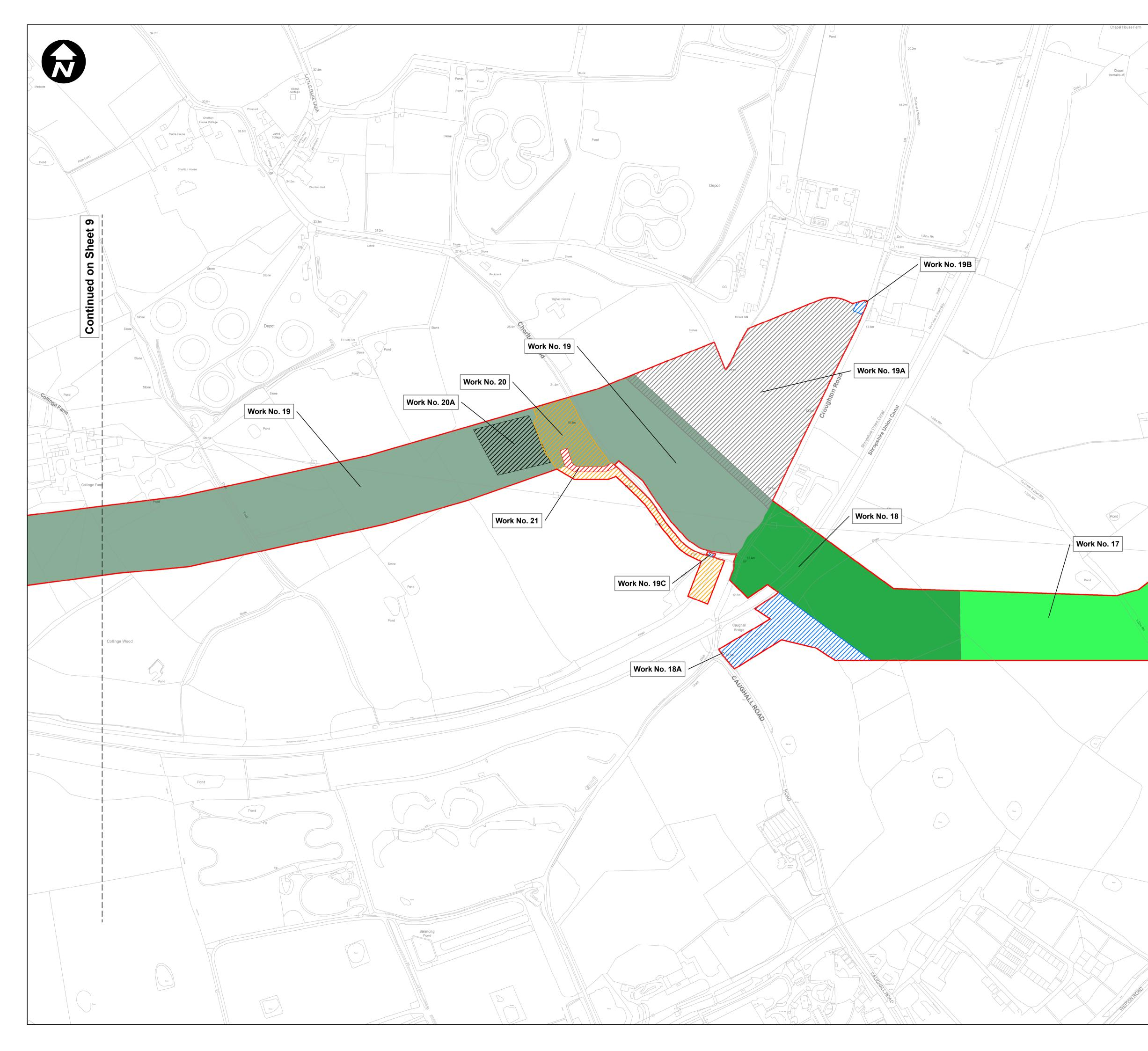
25/08/2023

VB

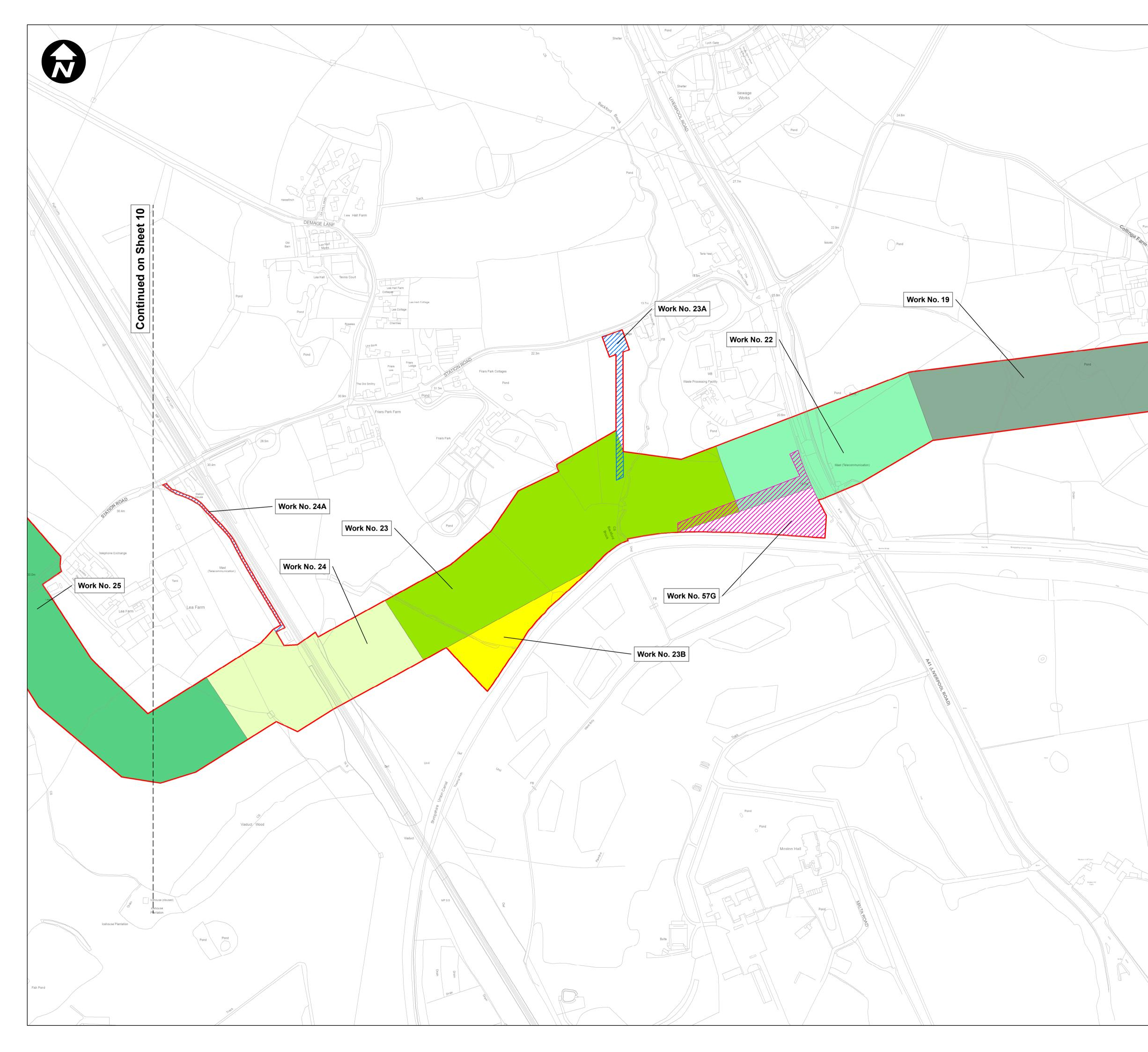
	A5117 A41 Cei Connah / A5116 Connah / Si Quay A5116 C Shotton A56 A51 Chester
	lits: Contains OS data © nd database right 2020
Key:	na database ngn 2020
	Order Limits
	Work No. 13 - Carbon Dioxide Pipeline Works
	Work No. 13A - Temporary Working Area
	Work No. 14 - Carbon Dioxide Pipeline Works
	Work No. 14A - Permanent Access
	Work No. 15 - Carbon Dioxide Pipeline Works
	Work No. 15A - Temporary Logistics and Construction Compound
	Work No. 15B - Temporary Access
/////	Work No. 15C - Permanent Access
	Work No. 57E - Environmental Mitigation Area
	Work No. 57F - Environmental Mitigation Area



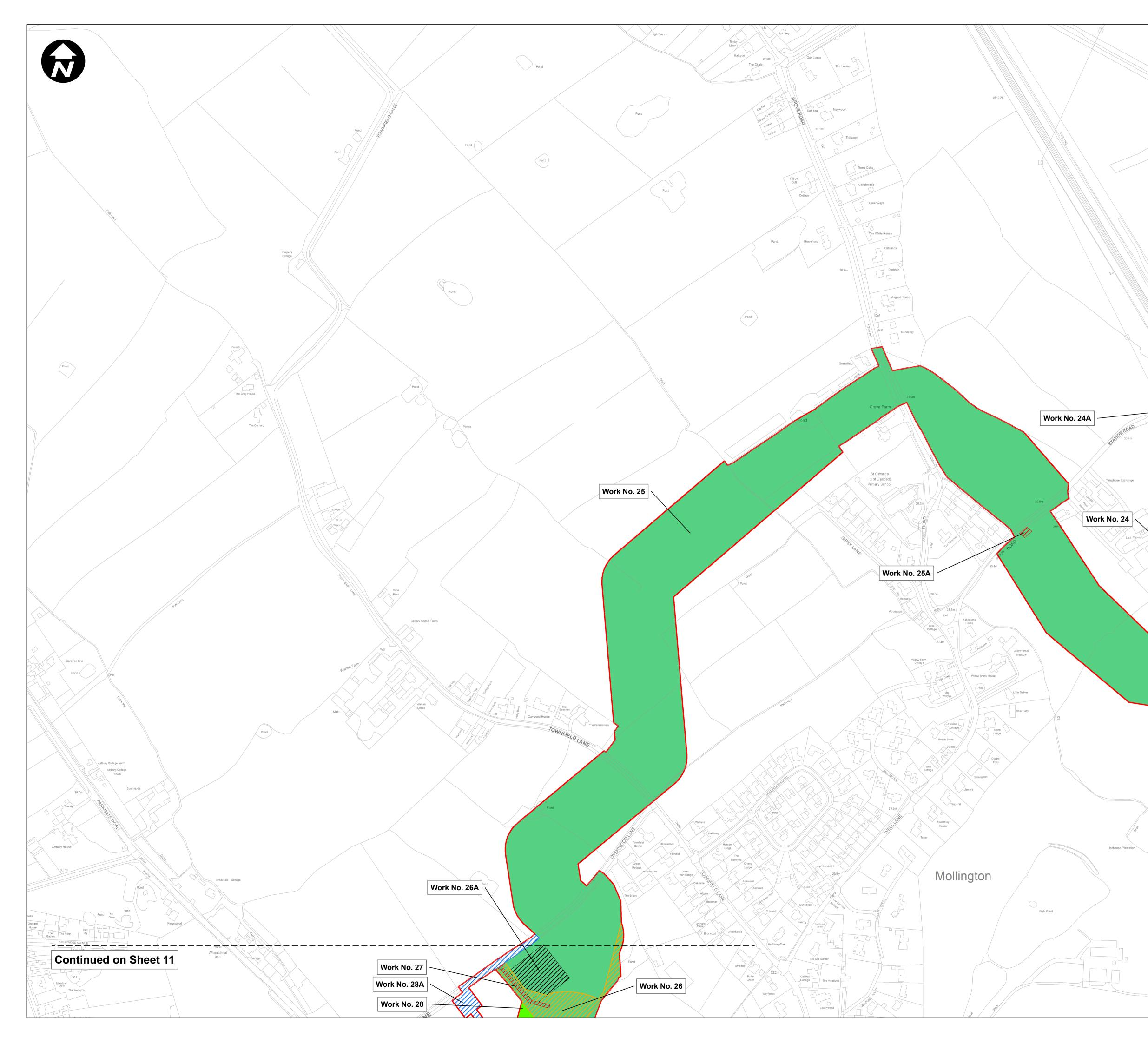
	statyn		Heswall	Bebington	+
FB		Marine .	Neston	AA	
	A55	Treffynnon / Holywell		A550 Elles Port	smere
	Caerwys		Filint	A5117 A41	
	X	21. 5	Cei Conn. Connah'S	ah/	M03
		- All	( Shotto A494	c	A56 A51
	1 2 1	Range	Bwd@/ Buckley	A55	NY Y
	Service Layer Credits: Crown Copyright and			ASS	:350,000
Hadk	Key:	Order Limits			
		Work No. 15 -	Carbon Dioxi	de Pipeline W	orks
	١	Work No. 16 -	Carbon Dioxi	de Pipeline W	orks
		Work No. 16A	- Permanent	Access	
		Work No. 16B	Tomporany		
		WORKING. TOD	- Temporary /	100035	
	N	Work No. 17 -	Carbon Dioxi	de Pipeline W	orks
	////// v	Work No. 17A	- Permanent	Access	
		Work No. 17B	- Permanent	Access	
$\langle \rangle$					
Hill Farm					
Lower Farm					
LB	н	RH	PT	VB	25/08/2023
82m	G	RH	PT	VB	26/06/2023
	F	RH	PT	VB	15/06/2023
Poklands The Oaks	E	NC	PT	VB	18/05/2023
	D	RH	PT	VB	28/04/2023
des 12.0m	С	NC	PT	VB	13/01/2023
	В	NC	PT	VB	13/01/2023
	А	NC	PT	VB	21/09/2022
	REVISION	DRAWN	CHECKED	APPROVED	DATE
A CALLER CONTRACTOR OF CONTRAC	SCALE: '	1:2,500			
Har I					
	0 5	50 10	0	200	
				Me Me	etres
Pond		produced by p	permission of	Ordnance S	urvey on
	behalf of HN	ISO			
	Contains O	S data © Crov	wn Copyright	and databas	e right 2023
	Hyd	Net	Nor	th W	lect
Pond	•• • • •				691
		_			
			arhan	Diovid	do
Pond	<u></u> пу	/Net C			ue
Point		Pipe	eline D		
	DRAWING TITI				
		KS PLAN			
	A				I
Pond			RENCE		
	<b>DRAWING STA</b> FINAL FOR	A <mark>TUS</mark> R DCO EXAMIN	NATION - SUE	MITTED AT D	EADLINE 7
	drawn RH			oved ai VB	UTHORISED AV
	SCALE @ A1 S		DATE	• •	REVISION
	1:2,		25/08	/2023	H
	DRAWING NUI				
		EN070007	ע ג כ ח_ז	D_Shaat 7	7
			-U.Z.4-VV		
	<u> </u>				



Notion       Notion       1:350,00         Worvin       Wirwin       1:350,00         Wirwin       Wirwin       1:350,00         Wirwin       Wirwin       1:360,00         Wirwin       1:000,000       Wirwin         Wirwin       1:0000,000       Wirwin         Wirwin       1:000,000       Wirwin	with South States			A552	WOX K	M
Worvin       Image: Control of Control Contro Control Control Contend Control Control Conterve Control Control			P West KITE			562 A5300
			ild Road	XBAY	Bebington	+
Wervin       Isstered         Vervin       Isstered         Vervin       Vervin			the second		al land	around
Wervin         Image: State of the sta	Farm		Treffynnon	Neston	A550	esmereM
Offer Limits       1:350,00         View       Order Limits         Wich No. 18 - Carbon Dioxide Pipeline Works       Work No. 18 - Carbon Dioxide Pipeline Works         Wich No. 18 - Carbon Dioxide Pipeline Works       Work No. 18 - Carbon Dioxide Pipeline Works         Wich No. 19 - Carbon Dioxide Pipeline Works       Work No. 19 - Carbon Dioxide Pipeline Works         Wich No. 19 - Carbon Dioxide Pipeline Works       Work No. 19 - Temporary Access         Wich No. 19 - Carbon Dioxide Pipeline Works       Work No. 19 - Temporary Access         Wich No. 19 - Carbon Dioxide Pipeline Works       Work No. 19 - Temporary Access         Wich No. 19 - Temporary Access       Work No. 19 - Temporary Logistics and Construction Compound         Wich No. 21 - Permanent Access       Work No. 21 - Permanent Access         Wick No. 21 - Permanent Access       Wick No. 21 - Permanent Access         Wick No. 21 - Demanent Access       Wick No. 21 - Permanent Access         Wick No. 21 - Demanent Access       Wick No. 21 - Permanent Access         Wick No. 21 - Demanent Access       Wick No. 21 - Permanent Access         Wick No. 21 - Demanent Access       Wick No. 21 - Permanent Access         Wick No. 21 - Demanent Access       Micesson         Scale: 1: 2: 500       Micesson         Micesson       Dialoidee Pipeline Works         Micesson       Micesson <th>Wervin</th> <th>A55</th> <th>Holywell</th> <th>V Eflict</th> <th></th> <th>ort</th>	Wervin	A55	Holywell	V Eflict		ort
Mark No. 17 - Carbon Dioxide Pipeline Works         Werk No. 18 - Carbon Dioxide Pipeline Works         Werk No. 18 - Carbon Dioxide Pipeline Works         Werk No. 19 - Temporary Access         Werk No. 21 - Permanent Access         Mapping reproduced by permission of Ordinance Survey or         Contains OS data © Crown Copyright and database right 20         Mapping reproduced by permission of Ordinance Survey or         Contains OS data © Crown Copyright and database right 20         Mapping reproduced by permission of Ordinance Survey or         Contains OS data © Crown Copyright and database right 20         MURT BY DEAD NEC		Caerwys			A5117 A41	J.
Normalization         1:350,000           Key:         Order Limits           Work No. 12 - Carbon Dioxide Pipeline Works         Work No. 18 - Carbon Dioxide Pipeline Works           Work No. 18 - Carbon Dioxide Pipeline Works         Work No. 19 - Carbon Dioxide Pipeline Works           Work No. 19 - Carbon Dioxide Pipeline Works         Work No. 19 - Carbon Dioxide Pipeline Works           Work No. 19 - Carbon Dioxide Pipeline Works         Work No. 19 - Carbon Dioxide Pipeline Works           Work No. 19 - Carbon Dioxide Pipeline Works         Work No. 19 - Temporary Logistics and           Work No. 19 - Temporary Logistics and         Work No. 19 - Temporary Logistics and           Work No. 19 - Temporary Logistics and         Work No. 20 - Rock Bark Block Valve Station           Work No. 21 - Permanent Access         Work No. 21 - Permanent Access           Work No. 21 - Permanent Access         Work No. 21 - Permanent Access           Work No. 21 - Demorary Logistics and Isobore         Dioxec           State N C PT VB 1380/2022         No: PT VB 1380/2022           No: PT VB 1380/2022         No: PT VB 1380/2022           No: Drawn Creterke APPROVED Arec         Scale: 1:2,500           Di Sou         100         200           Mighting reproduced by permission of Ordnance Survey on Enclose State 8 Crown Copyright and database right 2012           Dreter thrue         WORKS PLAIN REGULATIO	Pond	A.	8.53	Cei Conn Connah'S	ah / A511	6 M53
Image: Section of Control of Con			The second	A 494		A50 Chester
Key:         Order Limits           Work No. 17 - Carbon Dioxide Pipeline Works         Work No. 18 - Carbon Dioxide Pipeline Works           Work No. 19 - Carbon Dioxide Pipeline Works         Work No. 19 - Carbon Dioxide Pipeline Works           Work No. 19 - Carbon Dioxide Pipeline Works         Work No. 19 - Carbon Dioxide Pipeline Works           Work No. 19 - Carbon Dioxide Pipeline Works         Work No. 19 - Carbon Dioxide Pipeline Works           Work No. 19 - Carbon Dioxide Pipeline Works         Work No. 19 - Carbon Dioxide Pipeline Works           Work No. 19 - Carbon Dioxide Pipeline Works         Work No. 19 - Carbon Dioxide Pipeline Works           Work No. 19 - Carbon Dioxide Pipeline Works         Work No. 19 - Carbon Dioxide Pipeline Works           Work No. 19 - Carbon Dioxide Pipeline Works         Work No. 19 - Carbon Dioxide Pipeline Works           Work No. 20 - Temporary Logistics and Communication Compound         Work No. 21 - Permanent Access           Work No. 21 - Permanent Access         Work No. 21 - Permanent Access           Work No. 21 - Permanent Access         E No. PT V8 13001202           Contains OS data B Crown Copyright and database right 201         Mapping reproduced by permission of Ordnance Survey on behalf of HMSCP           Mapping reproduced by permission of Ordnance Survey on behalf of HMSCP         Mapping the Prove Dioxide Pipeline DCO           Mapping reproduced by permission of Ordnance Survey on behalf of HMSCP         Mapping temestane of Ordna		Service Layer Credits:	Contains OS data ©		A55	1.350 000
Work No. 17 - Carbon Dioxide Pipeline Works           Work No. 13 - Carbon Dioxide Pipeline Works           Work No. 13 - Carbon Dioxide Pipeline Works           Work No. 13 - Carbon Dioxide Pipeline Works           Work No. 19 - Tomporary Logistics and Carbon Dioxide Pipeline Works           Work No. 20 - Port Wast Station           Work No. 21 - Permanent Access           Work No. 20 - Port Wast Station           No C PT Vis 1301/202           C No C PT Vis 1301/202           N			atabase right 2020			1.000,000
Work No. 18 - Carbon Dioxide Pipeline Works           Work No. 18 - Carbon Dioxide Pipeline Works           Work No. 19 - Tomporary Logistics and Carbon Dioxide Pipeline Works           Work No. 20 - Permanent Access           Work No. 21 - Permanent Access           D         Pri           D         Pri           D         Pri           D         Solution           D         Solution           D         Solution           D         Solution           D         Solution <th></th> <th>C</th> <th>Order Limits</th> <th></th> <th></th> <th></th>		C	Order Limits			
Work No. 18 - Carbon Dioxide Pipeline Works           Work No. 18 - Carbon Dioxide Pipeline Works           Work No. 19 - Tomporary Logistics and Carbon Dioxide Pipeline Works           Work No. 20 - Permanent Access           Work No. 21 - Permanent Access           D         Pri           D         Pri           D         Pri           D         Solution           D         Solution           D         Solution           D         Solution           D         Solution <th></th> <th>v</th> <th>Vork No. 17 -</th> <th>Carbon Dioxi</th> <th>de Pipeline V</th> <th>Vorks</th>		v	Vork No. 17 -	Carbon Dioxi	de Pipeline V	Vorks
Work No. 184 - Tamporary Access           Work No. 184 - Tamporary Logistics and Construction Compound           Work No. 193 - Tamporary Logistics and Construction Compound           Work No. 193 - Tamporary Logistics and Construction Compound           Work No. 193 - Tamporary Logistics and Construction Compound           Work No. 204 - Rock Bank Block Valve Station           Work No. 204 - Tamporary Logistics and Construction Compound           Work No. 204 - Tamporary Logistics and Construction Compound           Work No. 21 - Permanent Access           Work No. 22 - Rock Bank Block Valve Station           No. PT         VB           Statistic Bank Block Valve Statistics           Marking MIKES						
Work No. 19 - Carbon Dioxide Pipeline Works           Work No. 19A. Temporary Logistics and Construction Compound           Work No. 19B. Temporary Access           Work No. 19B. Temporary Access           Work No. 20A. Temporary Logistics and Construction Compound           Work No. 20A. Temporary Logistics and Construction Compound           Work No. 20A. Temporary Logistics and Construction Compound           Work No. 21. Permanent Access           Work No. 22. Port VB           E         NC           PT         VB           SCALE: 1: 2;500           0         50           0         50           Mapping reproduced by permission of Ordnance Survey on Bahaif of MMSO.           Contains OS data @ Crown Copyright and database right 20: Project TITLE           Hyphole For Doc Examinantion - Subemittred At Deabline WorkSP LAN FOR DOC EX		V	Vork No. 18 -	Carbon Dioxi	de Pipeline v	Vorks
Work No. 19A - Temporary Logistics and Construction Compound         Work No. 19B - Temporary Access         Work No. 20 - Rock Bark Block Valve Station         Work No. 20 - Rock Bark Block Valve Station         Work No. 20 - Rock Bark Block Valve Station         Work No. 20 - Rock Bark Block Valve Station         Work No. 20 - Rock Bark Block Valve Station         Work No. 20 - Rock Bark Block Valve Station         Work No. 20 - Rock Bark Block Valve Station         Work No. 21 - Permanent Access         H       RH         P       RH         PT       VB         Scale       PT         Vork No. 21 - Permanent Access         H       RH         PT       VB         Scale       PT         VB       130/1/202         P       NC         PT       VB         Scale: 1:2,500       200         Metres       Metres         Scale: 1:2,500       200         Mapping reproduced by permission of Ordnance Survey on behalf of HMSO         Contains OS data @ Crown Copyright and database right 201         Mapping reproduced by permission of Ordnance Survey on behalf of HMSO         Mapping reproduced by permission of Ordnance Survey on behalf of HMSO         Drawne strue <th></th> <th>v</th> <th>Vork No. 18A</th> <th>- Temporary /</th> <th>Access</th> <th></th>		v	Vork No. 18A	- Temporary /	Access	
Construction Compound Work No. 198 - Temporary Access Work No. 20 - Rock Bank Block Valve Station Work No. 21 - Permanent Access Work No. 21 - Permanent Access H RH PT VB 2500202 F RH PT VB 2500202 F RH PT VB 18005202 C NC PT VB 1801522 REVISION DRAWN CHECKED APPROVED DATE SCALE: 1:2,500 D 50 100 200 Metres Mapping reproduced by permission of Ordnance Survey on Escale: 1:2,500 D 50 100 200 Metres Mapping reproduced by permission of Ordnance Survey on Behalf of HMSO Contains OS data © Crown Copyright and database right 20: HyNet Carbon Dioxide Pipeline DCO DRAWNG STATUE WORKS PLAN REGULATION 5(2)(i) APPLICATION DOCUMENT REFERENCE D.2.4 SHEET 8 DEMINION STATUE TINAL FOR DOC EXAMINATION - SUBMITTED AT DEADLINE TINAL FOR DOC EX		V	Vork No. 19 -	Carbon Dioxi	de Pipeline V	Vorks
Construction Compound Work No. 198 - Temporary Access Work No. 20 - Rock Bank Block Valve Station Work No. 21 - Permanent Access Work No. 21 - Permanent Access H RH PT VB 2500202 F RH PT VB 2500202 F RH PT VB 18005202 C NC PT VB 1801522 REVISION DRAWN CHECKED APPROVED DATE SCALE: 1:2,500 D 50 100 200 Metres Mapping reproduced by permission of Ordnance Survey on Escale: 1:2,500 D 50 100 200 Metres Mapping reproduced by permission of Ordnance Survey on Behalf of HMSO Contains OS data © Crown Copyright and database right 20: HyNet Carbon Dioxide Pipeline DCO DRAWNG STATUE WORKS PLAN REGULATION 5(2)(i) APPLICATION DOCUMENT REFERENCE D.2.4 SHEET 8 DEMINION STATUE TINAL FOR DOC EXAMINATION - SUBMITTED AT DEADLINE TINAL FOR DOC EX		V//////	Vork No. 19A	- Temporary I	_ogistics and	
Work No. 19C - Temporary Access           Work No. 20 - Rock Bank Block Valve Station           Work No. 20 - Rock Bank Block Valve Station           Work No. 20 - Temporary Logistics and           Construction Compound           Work No. 21 - Permanent Access           H         RH           PT         VB           Construction Compound           Work No. 21 - Permanent Access           H         RH           PT         VB           Construction Compound           Work No. 21 - Permanent Access           H         RH           PT         VB           Construction Compound           Work No. 21 - Permanent Access           H         RH           PT         VB           Social PT         VB           VB         13/01/202           Concept         VB           Social PT         VB           Social PT         VB           Social PT         VB           VB         200           Mapping reproduced by permission of Ordnance Survey on behaff of HMSO           Contains OS data @ Crown Copyright and database right 200           PROJECT TITLE           HyNet Carbon Dioxide pipeline DCO		<i></i> c	Construction C	Compound	•	
Work No. 20 - Rock Bank Block Valve Station           Work No. 20A - Temporary Logistics and Construction Compound           Work No. 21 - Permanent Access           H         RH         PT         VB         25008202           G         RH         PT         VB         25008202           C         NC         PT         VB         15005202           D         RH         PT         VB         25004202           C         NC         PT         VB         1301202           A         NC         PT         VB         1301202           C         NC         PT         VB         1301202           C         NC         PT         VB         200           MEDET         SCALE: 1:2,500         Metres         Metres           Contains OS data @ Crown Copyright and database right		v v	Vork No. 19B	- Temporary	Access	
Work No. 20 - Rock Bank Block Valve Station           Work No. 20A - Temporary Logistics and Construction Compound           Work No. 21 - Permanent Access           H         RH         PT         VB         25008202           G         RH         PT         VB         25008202           C         NC         PT         VB         15005202           D         RH         PT         VB         25004202           C         NC         PT         VB         1301202           A         NC         PT         VB         1301202           C         NC         PT         VB         1301202           C         NC         PT         VB         200           MEDET         SCALE: 1:2,500         Metres         Metres           Contains OS data @ Crown Copyright and database right		////// v	Vork No. 19C	- Temporary	Access	
Work No. 20A - Temporary Logistics and Construction Compound         Work No. 21 - Permanent Access         H       RH       PT       VB       2608/202         G       RH       PT       VB       2608/202         G       RH       PT       VB       2608/202         F       RH       PT       VB       2608/202         C       NC       PT       VB       1506/202         D       RH       PT       VB       1301/202         C       NC       PT       VB       1301/202         A       NC       PT       VB       1301/202         REVISION       DRAWN       CHECKED       APPROVED       DATE         SCALE: 1:2,500       0       200       Metres         Mapping reproduced by permission of Ordnance Survey on behaf of HMSO       Contains OS data @ Crown Copyright and database right 201         Contains OS data @ Crown Copyright and database right 201       NCHECKED       ApPLICATION DOCUMENT REFERENCE D.2.4 SHEET 8       SHEET 8 <tr< th=""><th></th><th></th><th></th><th></th><th></th><th>ation</th></tr<>						ation
Construction Compound           Work No. 21 - Permanent Access           H         RH         PT         V8         25/08/202           G         RH         PT         V8         25/08/202           G         RH         PT         V8         25/08/202           F         RH         PT         V8         25/08/202           F         RH         PT         V8         25/08/202           F         RH         PT         V8         15/06/202           E         NC         PT         V8         15/06/202           C         NC         PT         V8         13/01/202           A         NC         PT         V8         13/01/202           A         NC         PT         V8         13/01/202           REVISION         DRAWN         CHECKED         APPROVED         Date           SCALE:         1:2,2500         Q0         Q0         Metres <th< th=""><th>Wervin</th><th></th><th></th><th></th><th></th><th></th></th<>	Wervin					
Work No. 21 - Permanent Access         Image: Colspan="2">Work No. 21 - Permanent Access         Image: Colspan="2">Image: Colspan="2" Image:	BII				_ogistics and	
Image: Non-Addition of the second					ccess	
H       RH       PT       VB       25/08/202         G       RH       PT       VB       26/06/202         F       RH       PT       VB       15/06/202         E       NC       PT       VB       15/06/202         D       RH       PT       VB       15/06/202         D       RH       PT       VB       18/05/202         D       RH       PT       VB       18/05/202         D       RH       PT       VB       18/05/202         C       NC       PT       VB       13/01/202         A       NC       PT       VB       13/01/202         B       NC       PT       VB       20/00         Methods       D0       200       Methods       Methods         D       MSO       Contains OS data @ Crown Copyright and database right 20/0       Aureeto         Monetor TitLe <th>Path</th> <th></th> <th></th> <th>. Smanent A</th> <th></th> <th></th>	Path			. Smanent A		
Image: None of the state o						
G       RH       PT       VB       26/06/202         F       RH       PT       VB       15/06/202         E       NC       PT       VB       18/05/202         D       RH       PT       VB       18/05/202         D       RH       PT       VB       18/05/202         D       RH       PT       VB       18/05/202         C       NC       PT       VB       13/01/202         C       NC       PT       VB       13/01/202         A       NC       PT       VB       13/01/202         Revision       Drawn       Checked       APPROVED       Date         SCALE       11/2,500       O       O       O       D         Contains       OS<	Track					
G       RH       PT       VB       26/06/202         F       RH       PT       VB       15/06/202         E       NC       PT       VB       18/05/202         D       RH       PT       VB       18/05/202         D       RH       PT       VB       18/05/202         D       RH       PT       VB       18/05/202         C       NC       PT       VB       13/01/202         C       NC       PT       VB       13/01/202         A       NC       PT       VB       13/01/202         Revision       Drawn       Checked       APPROVED       Date         SCALE       11/2,500       O       O       O       D         Contains       OS<						
G       RH       PT       VB       26/06/202         F       RH       PT       VB       15/06/202         E       NC       PT       VB       18/05/202         D       RH       PT       VB       18/05/202         D       RH       PT       VB       18/05/202         D       RH       PT       VB       18/05/202         C       NC       PT       VB       13/01/202         C       NC       PT       VB       13/01/202         A       NC       PT       VB       13/01/202         Revision       Drawn       Checked       APPROVED       Date         SCALE       11/2,500       O       O       O       D         Contains       OS<						
G       RH       PT       VB       26/06/202         F       RH       PT       VB       15/06/202         E       NC       PT       VB       18/05/202         D       RH       PT       VB       18/05/202         D       RH       PT       VB       18/05/202         D       RH       PT       VB       18/05/202         C       NC       PT       VB       13/01/202         C       NC       PT       VB       13/01/202         A       NC       PT       VB       13/01/202         Revision       Drawin       Checked       APPROved       Date         SCALE:       1:2,500       O       O       50       100       200         Contains OS data @ Crown Copyright and database right 200       Contains OS data @ Crown Copyright and database right 200       Date         Brouject Title       HyNet Carbon Dioxid						
G       RH       PT       VB       26/06/202         F       RH       PT       VB       15/06/202         E       NC       PT       VB       18/05/202         D       RH       PT       VB       18/05/202         D       RH       PT       VB       18/05/202         D       RH       PT       VB       18/05/202         C       NC       PT       VB       13/01/202         C       NC       PT       VB       13/01/202         A       NC       PT       VB       13/01/202         Revision       Drawn       Checked       APPROVED       Date         SCALE       11/2,500       O       O       O       D         Contains       OS<						
F       RH       PT       VB       1506/202         E       NC       PT       VB       18/05/202         D       RH       PT       VB       28/04/202         C       NC       PT       VB       13/01/202         B       NC       PT       VB       13/01/202         B       NC       PT       VB       13/01/202         A       NC       PT       VB       ADV         Metres       Metres       Metres       Metres         Mapping reproduced by permission of Ordnance Survey on behalf of HMSO       Contains OS data @ Crown Copyright and database right 20/0         Drawing Title       HyNet Carbon Dioxide Pipeline DCO       Disoude Diagon Dioxide Pipeline DCO <t< th=""><th></th><th>Н</th><th>RH</th><th>PT</th><th>VB</th><th>25/08/2023</th></t<>		Н	RH	PT	VB	25/08/2023
E       NC       PT       VB       18/05/202         D       RH       PT       VB       28/04/202         C       NC       PT       VB       13/01/202         B       NC       PT       VB       13/01/202         B       NC       PT       VB       13/01/202         A       NC       PT       VB       14/02         SCALE:       1:2,500       0       0       200         Contains OS data @ Crown Copyright and database right 20/0       Contains OS data @ Crown Copyright and database right 20/0         PROJECT TITLE       HyNet Carbon Dioxide pipeline DCO       Dravero Title       NC		G	RH	PT	VB	26/06/2023
D       RH       PT       VB       28/04/202         C       NC       PT       VB       13/01/202         B       NC       PT       VB       13/01/202         A       NC       PT       VB       13/01/202         A       NC       PT       VB       13/01/202         REVISION       DRAWN       CHECKED       APPROVED       Date         SCALE:       1:2,500       0       50       100       200         Metres       Mapping reproduced by permission of Ordnance Survey on behalf of HMSO       Contains OS data © Crown Copyright and database right 203         Continued on Street       PROJECT TITLE       HyNet Carbon Dioxide Pipeline DCO         DRAWING TITLE       WORKS PLAN REGULATION 5(2)(j)       APPLICATION DOCUMENT         REFERENCE D.2.4       SHEET 8         DRAWING STATUS       FINAL FOR DCO EXAMINATION - SUBMITTED AT DEADLINE:         DRAWING STATUS       DRAWING STATUS       AV         CHECKED       APPROVED       AUTHORISED         RH       PT       VB       AV		F	RH	PT	VB	15/06/2023
C NC PT VB 13/01/202 B NC PT VB 13/01/202 A NC PT VB 21/09/202 REVISION DRAWN CHECKED APPROVED DATE SCALE: 1:2,500 0 50 100 200 Metres Mapping reproduced by permission of Ordnance Survey on behalf of HMSO Contains OS data © Crown Copyright and database right 202 HyNet Carbon Dioxide PROJECT TITLE PROJECT TITLE PROJECT TITLE WORKS PLAN REGULATION 5(2)(j) APPLICATION DOCUMENT REFERENCE D.2.4 SHEET 8 DRAWING STATUS FINAL FOR DCO EXAMINATION - SUBMITTED AT DEADLINE: DRAWING CHECKED APPROVED AUTHORISED AV		E	NC	PT	VB	18/05/2023
C NC PT VB 13/01/202 B NC PT VB 13/01/202 A NC PT VB 21/09/202 REVISION DRAWN CHECKED APPROVED DATE SCALE: 1:2,500 0 50 100 200 Metres Mapping reproduced by permission of Ordnance Survey on behalf of HMSO Contains OS data © Crown Copyright and database right 202 HyNet Carbon Dioxide PROJECT TITLE PROJECT TITLE PROJECT TITLE WORKS PLAN REGULATION 5(2)(j) APPLICATION DOCUMENT REFERENCE D.2.4 SHEET 8 DRAWING STATUS FINAL FOR DCO EXAMINATION - SUBMITTED AT DEADLINE: DRAWING CHECKED APPROVED AUTHORISED AV						
B       NC       PT       VB       13/01/202         A       NC       PT       VB       21/09/202         REVISION       DRAWN       CHECKED       APPROVED       DATE         SCALE:       1:2,500       0       50       100       200         Mapping reproduced by permission of Ordnance Survey on behalf of HMSO       Contains OS data @ Crown Copyright and database right 202         Mapping reproduced by permission of Ordnance Survey on behalf of HMSO       Contains OS data @ Crown Copyright and database right 202         PROJECT TIFLE       HyNet Carbon Dioxide Pipeline DCO       Project TIFLE         WORKS PLAN REGULATION 5(2)(j)       APPLICATION DOCUMENT         REFERENCE D.2.4       SHEET 8         DRAWING STATUS       FINAL FOR DCO EXAMINATION - SUBMITTED AT DEADLINE TO A DEADLINE						
A       NC       PT       VB       21/09/202         REVISION       DRAWN       CHECKED       APPROVED       DATE         SCALE:       1:2,500       0       50       100       200         Mapping reproduced by permission of Ordnance Survey on behalf of HMSO       Metres         Contains OS data © Crown Copyright and database right 202         HyNet North Wees         PROJECT TITLE         PROJECT TITLE         HyNet Carbon Dioxide pipeline DCO         Drawing strile         WORKS PLAN REGULATION 5(2)(j)         APPLICATION DOCUMENT         REFERENCE D.2.4         SHEET 8         Drawing strile         Mayning strile         DRAWING strile         PROJECT TITLE						
REVISION       DRAWN       CHECKED       APPROVED       Date         SCALE: 1:2,500       0       50       100       200       Metres         0       50       100       200       Metres         Mapping reproduced by permission of Ordnance Survey on behalf of HMSO       Contains OS data © Crown Copyright and database right 202         Contains OS data © Crown Copyright and database right 202       HyNet Carbon Dioxide Pipeline DCO         PROJECT TITLE       HyNet Carbon Dioxide Pipeline DCO         DRAWING STITLE       WORKS PLAN REGULATION 5(2)(j)         VORKS PLAN REGULATION 5(2)(j)       APPLICATION DOCUMENT REFERENCE D.2.4 SHEET 8         DRAWING STATUS       FINAL FOR DCO EXAMINATION - SUBMITTED AT DEADLINE         NAL FOR DCO EXAMINATION - SUBMITTED AT DEADLINE       AV						13/01/2023
SCALE: 1:2,500         0       50       100       200         Mapping reproduced by permission of Ordnance Survey on behalf of HMSO         Contains OS data © Crown Copyright and database right 202         HyNet North Wess         PROJECT TITLE         HyNet Carbon Dioxide Pipeline DCO         DRAWING TITLE         WORKS PLAN REGULATION 5(2)(j)         APPLICATION DOCUMENT REFERENCE D.2.4         SHEET 8         DRAWING STATUS         FINAL FOR DCO EXAMINATION - SUBMITTED AT DEADLINE         DRAWIN CHECKED       APPROVED         RH       PT         VB       AV		A	NC	PT	VB	21/09/2022
Image: State of the state		REVISION	DRAWN	CHECKED	APPROVED	DATE
Mapping reproduced by permission of Ordnance Survey on behalf of HMSO         Contains OS data © Crown Copyright and database right 202         HyNet North Wess         PROJECT TITLE         HyNet Carbon Dioxide pipeline DCO         Drawing TiTLE         WORKS PLAN REGULATION 5(2)(j) APPLICATION DOCUMENT REFERENCE D.2.4 SHEET 8         Drawing status         FINAL FOR DCO EXAMINATION - SUBMITTED AT DEADLINE         Drawing status         FINAL FOR DCO EXAMINATION - SUBMITTED AT DEADLINE         Drawing MH       CHECKED       APPROVED         AUTHORISED		SCALE: 1	:2,500	ļ		
Mapping reproduced by permission of Ordnance Survey on behalf of HMSO         Contains OS data © Crown Copyright and database right 202         HyNet North Wess         PROJECT TITLE         HyNet Carbon Dioxide pipeline DCO         Drawing TiTLE         WORKS PLAN REGULATION 5(2)(j) APPLICATION DOCUMENT REFERENCE D.2.4 SHEET 8         Drawing status         FINAL FOR DCO EXAMINATION - SUBMITTED AT DEADLINE         Drawing status         FINAL FOR DCO EXAMINATION - SUBMITTED AT DEADLINE         Drawing MH       CHECKED       APPROVED         AUTHORISED						
Mapping reproduced by permission of Ordnance Survey on behalf of HMSO         Contains OS data @ Crown Copyright and database right 202         HyNet North Wess         PROJECT TITLE         HyNet Carbon Dioxide Pipeline DCO         DRAWING TITLE         WORKS PLAN REGULATION 5(2)(j) APPLICATION DOCUMENT REFERENCE D.2.4 SHEET 8         DRAWING STATUS         FINAL FOR DCO EXAMINATION - SUBMITTED AT DEADLINE         DRAWING STATUS         FINAL FOR DCO EXAMINATION - SUBMITTED AT DEADLINE         DRAWING RH         RH       PT         VB       AV		0 5	50 10	0		
Prove       Contains OS data © Crown Copyright and database right 202         HyNet North Wes         PROJECT TITLE         HyNet Carbon Dioxide         Pipeline DCO         DRAWING TITLE         WORKS PLAN REGULATION 5(2)(j)         APPLICATION DOCUMENT         REFERENCE D.2.4         SHEET 8         DRAWING STATUS         FINAL FOR DCO EXAMINATION - SUBMITTED AT DEADLINE         DRAWING STATUS         FINAL FOR DCO EXAMINATION - SUBMITTED AT DEADLINE					M	etres
Prove       Contains OS data © Crown Copyright and database right 202         HyNet North Wes         PROJECT TITLE         HyNet Carbon Dioxide         Pipeline DCO         DRAWING TITLE         WORKS PLAN REGULATION 5(2)(j)         APPLICATION DOCUMENT         REFERENCE D.2.4         SHEET 8         DRAWING STATUS         FINAL FOR DCO EXAMINATION - SUBMITTED AT DEADLINE         DRAWING STATUS         FINAL FOR DCO EXAMINATION - SUBMITTED AT DEADLINE				permission of	f Ordnance \$	Survey on
Continued on Speet 7       Project Title       HyNet Carbon Dioxide pipeline DCO         Drawing Title       WORKS PLAN REGULATION 5(2)(j) APPLICATION DOCUMENT REFERENCE D.2.4 SHEET 8         Drawing status       Final For DCO EXAMINATION - SUBMITTED AT DEADLINE         Marking Market Proved       Authorised AV						
PROJECT TITLE PROJECT TITLE HyNet Carbon Dioxide Pipeline DCO DRAWING TITLE WORKS PLAN REGULATION 5(2)(j) APPLICATION DOCUMENT REFERENCE D.2.4 SHEET 8 DRAWING STATUS FINAL FOR DCO EXAMINATION - SUBMITTED AT DEADLINE MANY CHECKED APPROVED AUTHORISED AV	Pond	Contains OS	data © Crov	wn Copyright	and databa	se right 2023
PROJECT TITLE PROJECT TITLE HyNet Carbon Dioxide Pipeline DCO DRAWING TITLE WORKS PLAN REGULATION 5(2)(j) APPLICATION DOCUMENT REFERENCE D.2.4 SHEET 8 DRAWING STATUS FINAL FOR DCO EXAMINATION - SUBMITTED AT DEADLINE MANY CHECKED APPROVED AUTHORISED AV						
PROJECT TITLE PROJECT TITLE HyNet Carbon Dioxide Pipeline DCO DRAWING TITLE WORKS PLAN REGULATION 5(2)(j) APPLICATION DOCUMENT REFERENCE D.2.4 SHEET 8 DRAWING STATUS FINAL FOR DCO EXAMINATION - SUBMITTED AT DEADLINE MANY CHECKED APPROVED AUTHORISED AV	$\sim$	Hv	Vot	Nor	th V	Vect
OS       Spect       Drawing title         DRAWING TITLE       WORKS PLAN REGULATION 5(2)(j)         APPLICATION DOCUMENT       REFERENCE D.2.4         SHEET 8       DRAWING STATUS         J3220       JRAWN CHECKED         APPLICATION - SUBMITTED AT DEADLINE         MRAWN       CHECKED         APPROVED       AUTHORISED         RH       PT         VB       AV		••				<b>VG</b> JI
OS       Spect       Drawing title         DRAWING TITLE       WORKS PLAN REGULATION 5(2)(j)         APPLICATION DOCUMENT       REFERENCE D.2.4         SHEET 8       DRAWING STATUS         J3220       JRAWN CHECKED         APPLICATION - SUBMITTED AT DEADLINE         MRAWN       CHECKED         APPROVED       AUTHORISED         RH       PT         VB       AV	ont		_			
OS       Spect       Drawing title         DRAWING TITLE       WORKS PLAN REGULATION 5(2)(j)         APPLICATION DOCUMENT       REFERENCE D.2.4         SHEET 8       DRAWING STATUS         J3220       JRAWN CHECKED         APPLICATION - SUBMITTED AT DEADLINE         MRAWN       CHECKED         APPROVED       AUTHORISED         RH       PT         VB       AV				arhon	Diovi	do
OS       Spect       Drawing title         DRAWING TITLE       WORKS PLAN REGULATION 5(2)(j)         APPLICATION DOCUMENT       REFERENCE D.2.4         SHEET 8       DRAWING STATUS         J3220       JRAWN CHECKED         APPLICATION - SUBMITTED AT DEADLINE         MRAWN       CHECKED         APPROVED       AUTHORISED         RH       PT         VB       AV	Pond Pond I					ue
Spect       T         DRAWING TITLE       WORKS PLAN REGULATION 5(2)(j)         APPLICATION DOCUMENT         REFERENCE D.2.4         SHEET 8         DRAWING STATUS         FINAL FOR DCO EXAMINATION - SUBMITTED AT DEADLINE         DRAWN       CHECKED         RH       PT         VB       AV			Pipe	eiine L		
APPLICATION DOCUMENT REFERENCE D.2.4 SHEET 8 JRAWING STATUS FINAL FOR DCO EXAMINATION - SUBMITTED AT DEADLINE DRAWN CHECKED APPROVED AUTHORISED RH PT VB AV						- ( - ) ( )
Image: Second state state     REFERENCE D.2.4 SHEET 8       Jack State     Drawing status FINAL FOR DCO EXAMINATION - SUBMITTED AT DEADLINE       Jack State     Drawn       CHECKED     Approved       Authorised       RH     PT       VB     AV						
Jackwing status     Sheet 8       Jackwing status     FINAL FOR DCO EXAMINATION - SUBMITTED AT DEADLINE       Jackwing status     Drawing status       FINAL FOR DCO EXAMINATION - SUBMITTED AT DEADLINE       Drawing status     Drawing status       Brawing status     FINAL FOR DCO EXAMINATION - SUBMITTED AT DEADLINE       Drawing status     Drawing status       Brawing status     CHECKED       Approved     Authorised       RH     PT     VB       AV		A				11
DRAWING STATUS FINAL FOR DCO EXAMINATION - SUBMITTED AT DEADLINE DRAWN CHECKED APPROVED AUTHORISED RH PT VB AV						
32.2m       FINAL FOR DCO EXAMINATION - SUBMITTED AT DEADLINE         DRAWN       CHECKED       APPROVED       AUTHORISED         RH       PT       VB       AV		<b>BBBBBBBBBBBBB</b>			-	
drawncheckedapprovedauthorisedRHPTVBAV				NATION - SUE	BMITTED AT	DEADLINE 7
RH PT VB AV	J. J. J. LIII	DRAWN	CHECKER	)	OVED ,	
		SCALE @ A1 S	IZE	DATE		REVISION
1:2,500 25/08/2023 H		_		25/08	/2023	Н
DRAWING NUMBER	23.tm		IBER	-		
EN070007-D.2.4-WP-Sheet 8		E	EN070007	7-D.2.4-W	P-Sheet	8
	\					



Continued on Sheet 8 Store Store Collinge Fam	statyn Service Layer Credits: Crown Copyright and of Key: V V V V V V V V V V V V V V V V V V V	Drder Limits Vork No. 19 - Vork No. 22 - Vork No. 23 - Vork No. 23A Vork No. 23B Vork No. 24 - Vork No. 24 - Vork No. 24A	Heswall Neston Euclide Carbon Dioxi Carbon Dioxi Carbon Dioxi - Temporary A Carbon Dioxi - Temporary A Carbon Dioxi - Temporary A Carbon Dioxi	Asso For Asso For Ass	'orks 'orks 'orks
Collinge Wood					
	Н	RH	PT	VB	25/08/2023
Pond	G	RH	PT	VB	26/06/2023
	F	RH	PT	VB	15/06/2023
	E	NC	PT	VB	18/05/2023
	D	RH	PT	VB	28/04/2023
	С	NC	PT	VB	13/01/2023
	В	NC	PT	VB	13/01/2023
8	A	NC	PT	VB	21/09/2022
	REVISION	DRAWN	CHECKED	APPROVED	DATE
	SCALE: 1	:2,500			
			<b>O</b> permission of		etres urvey on
	Contains OS	S data © Crov Net Net C	wn Copyright <b>Nor</b> arbon eline E	th V Dioxid	<b>lest</b>
Perd Darin Track	A drawing sta	KS PLAN PPLICA REFE	N REGUI FION DO RENCE SHEET 9	CUMEN D.2.4	T
	DRAWN	CHECKEE			JTHORISED
				VB	JTHORISED AV
	SCALE @ A1 S		DATE	I	REVISION
	1:2,5	500	25/08	/2023	н
	DRAWING NUN		7-D.2.4-W	P-Sheet 9	)



	SHEET 10								
	<b>DRAWING STATUS</b> FINAL FOR DCO EXAMINATION - SUBMITTED AT DEADLINE 7								
	DRAWN CHECKED APPROVED AUTHOR								
Trac	RH PT VB					AV			
	SCALE @ A1 SIZE		DATE			REVISION			
	1:2,500 25/08/2023					Н			
	DRAWING NUMBER								
	ENC	70007	-D.2.4	4-WP-Sheet	1(	C			

	DRAWING TITLE
	WORKS PLAN REGULATION 5(2)(j)
	APPLICATION DOCUMENT
)	REFERENCE D.2.4

# HyNet Carbon Dioxide Pipeline DCO

### HyNet North West PROJECT TITLE

Contains OS data © Crown Copyright and database right 2023

200 Metres Mapping reproduced by permission of Ordnance Survey on behalf of HMSO

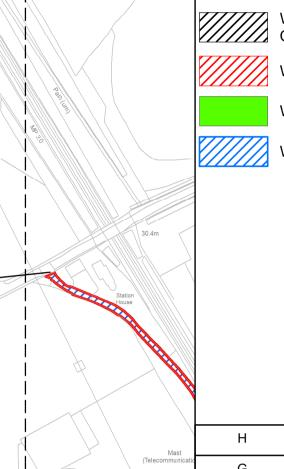
SCALE: 1:2,500 0 50 100 200						
	DRAWN	CHECKED	APPROVED	DATE		
А	NC	PT	VB	21/09/2022		
В	NC	PT	VB	13/01/2023		
С	NC	PT	VB	13/01/2023		
D	RH	PT	VB	28/04/2023		
E	NC	PT	VB	18/05/2023		
F	RH	PT	VB	15/06/2023		
G	RH	PT	VB	26/06/2023		

PT

RH

25/08/2023

VB



Lea Farm

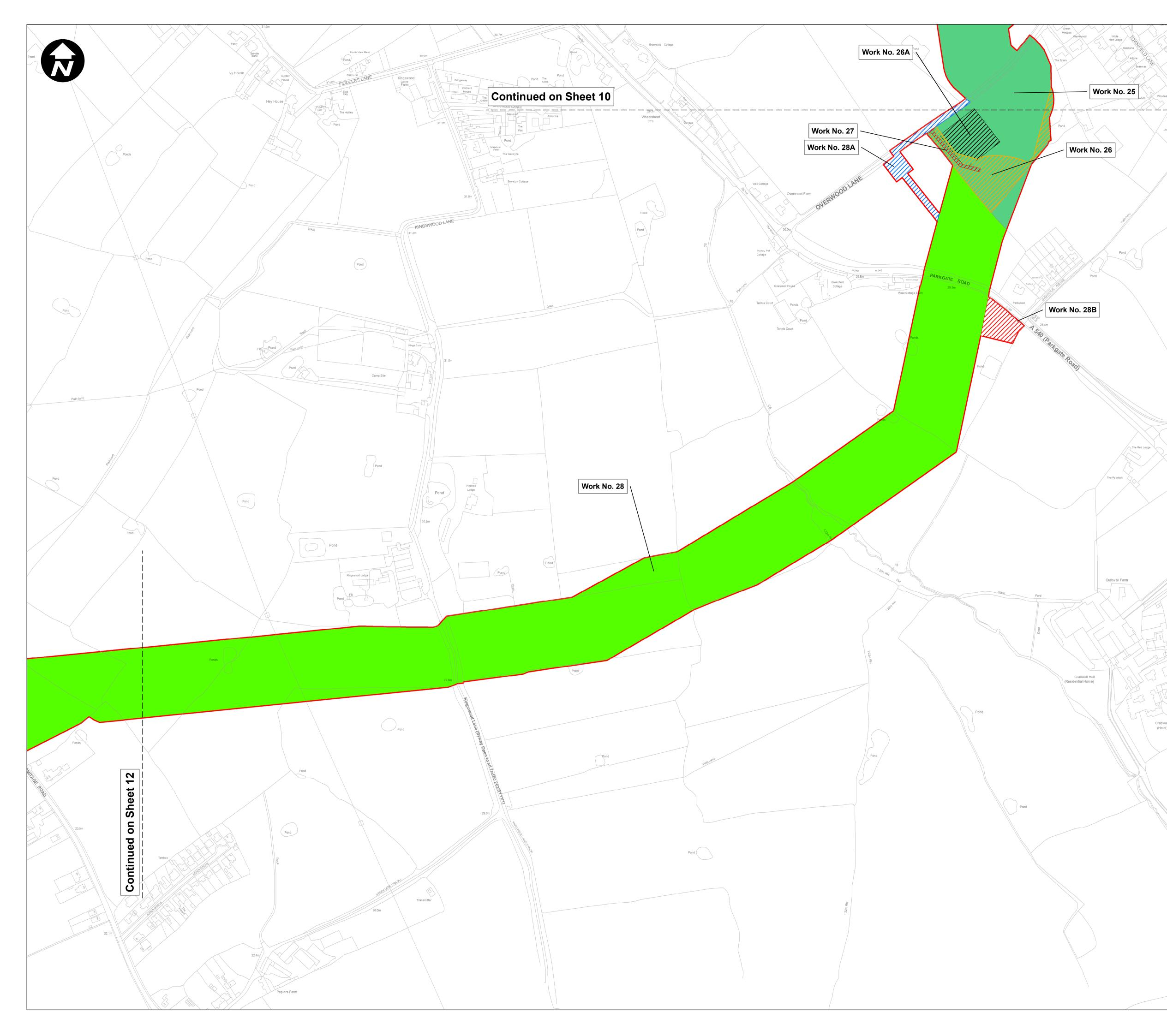
Continue

Q

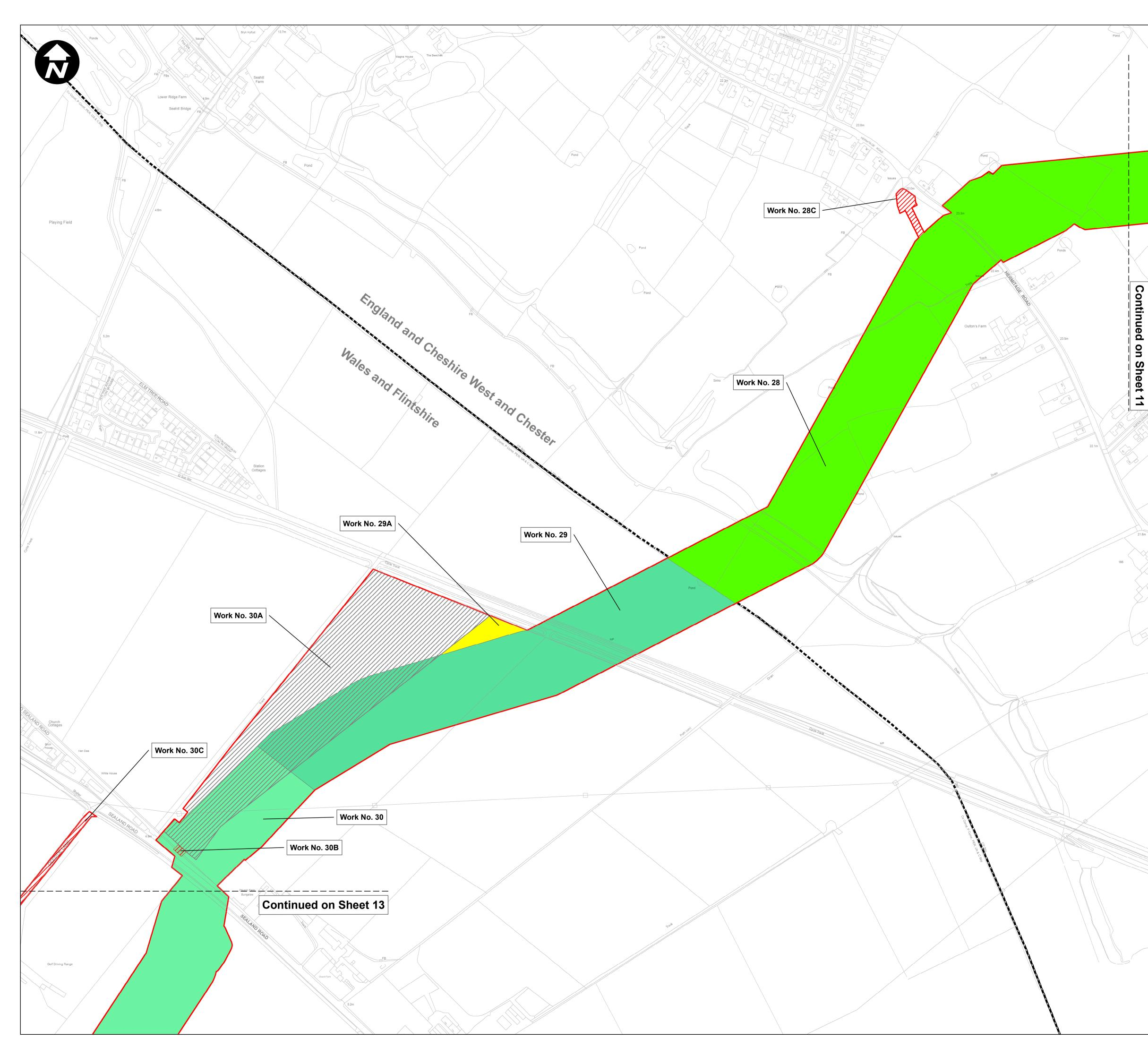
on

Sheet 9

	Clwydian Range edits: Contains OS data © and database right 2020
Key:	
	Order Limits
	Work No. 24 - Carbon Dioxide Pipeline Works
	Work No. 24A - Temporary Access
	Work No. 25 - Carbon Dioxide Pipeline Works
	Work No. 25A - Permanent Access
	Work No. 26 - Mollington Block Valve Station
	Work No. 26A - Temporary Logistics and Construction Compound
	Work No. 27 - Permanent Access
	Work No. 28 - Carbon Dioxide Pipeline Works
	Work No. 28A - Temporary Access



nyma	_				XETZ
Cherry Lodge	h Channe	West-Kirb	y A552	A41	62 A5300
Adswood	W	ild Road		A561	E-
Aedicula C	statyn	1 2 de	Heswall	Bebington	+
Unito consult		and the second	M	i3	around )
		Treffymon	Neston	A550 Elle	ismere M
aves	A55	/ Holywell	1. 1.29	Por	and the second sec
Half-Way-Tree	Caerwys		Y Fflint	A5117 A41	
GP	2 Th	$\langle \cdot \cdot \rangle$	Cei Conn. Connah'S		M53
		-117	Shotte		A56 A51
Butler Green	nh e	Iwydian	Bwde	C	chester
Wayfarers	Service Layer Credits: 0	Contains OS data ©	Buckley	A55	:350,000
	Crown Copyright and da	atabase right 2020		- PA	.000,000
		order Limits			
Rosebank					
Rose Farm	W	/ork No. 25 -	Carbon Dioxi	de Pipeline W	/orks
	И ПОЛИКИ И И ПОЛИКИ И П	lork No. 26	Mollington Bl	ock Valve Sta	tion
		VOIK INO. 20 -		JUK VAIVE SIA	
		Vork No. 26A	- Temporary l	ogistics and	
EFF			Jompound		
	W	/ork No. 27 -	Permanent A	ccess	
		Jork No. 28	Carbon Dioxi	da Dinalina M	lorks
		VOIK INO. 20 -			
	W	/ork No. 28A	- Temporary A	Access	
	////// W	/ork No. 28B	- Permanent	Access	
Issues					
26.8					
	Н	RH	PT	VB	25/08/2023
	G	RH	PT	VB	26/06/2023
	F	RH			
		RH	PT	VB	15/06/2023
	E	NC	PT	VB	18/05/2023
	E	NC			
	E	NC RH	PT	VB	28/04/2023
	E	NC			
	E	NC RH	PT	VB	28/04/2023
	E D C B	NC RH NC NC	PT PT PT	VB VB VB	28/04/2023 13/01/2023 13/01/2023
	E D C	NC RH NC	PT PT	VB VB	28/04/2023 13/01/2023
	E D C B	NC RH NC NC	PT PT PT	VB VB VB	28/04/2023 13/01/2023 13/01/2023
	E D C B A	NC RH NC NC NC DRAWN	PT PT PT PT	VB VB VB VB	28/04/2023 13/01/2023 13/01/2023 21/09/2022
Crabwall Lodge	E D C B A <b>REVISION</b>	NC RH NC NC NC DRAWN	PT PT PT PT	VB VB VB VB	28/04/2023 13/01/2023 13/01/2023 21/09/2022
Crabwall Lodge	E D C B A REVISION SCALE: 1	NC RH NC NC DRAWN :2,500	PT PT PT CHECKED	VB         VB         VB         VB         APPROVED	28/04/2023 13/01/2023 13/01/2023 21/09/2022
Crabwall Lodge	E D C B A REVISION SCALE: 1	NC RH NC NC NC DRAWN	PT PT PT CHECKED	VB VB VB APPROVED	28/04/2023 13/01/2023 13/01/2023 21/09/2022 DATE
Crabwall Lodge	E D C B A REVISION SCALE: 1	NC RH NC NC DRAWN :2,500	PT PT PT CHECKED	VB VB VB APPROVED	28/04/2023 13/01/2023 13/01/2023 21/09/2022
	E D C B A REVISION SCALE: 1	NC RH NC NC DRAWN :2,500	РТ РТ РТ <b>СНЕСКЕД</b>	VB VB VB APPROVED	28/04/2023 13/01/2023 13/01/2023 21/09/2022 DATE
	E D C B A REVISION SCALE: 1	NC RH NC NC NC <b>DRAWN</b> :2,500	PT PT PT CHECKED	VB VB VB APPROVED	28/04/2023 13/01/2023 13/01/2023 21/09/2022 DATE
	E D C B A REVISION SCALE: 1 0 5 Mapping rep behalf of HM	NC RH NC NC <b>DRAWN</b> :2,500	PT PT PT CHECKED	VB VB VB APPROVED	28/04/2023 13/01/2023 13/01/2023 21/09/2022 DATE DATE Survey on
	E D C B A REVISION SCALE: 1 0 5 Mapping rep behalf of HM	NC RH NC NC <b>DRAWN</b> :2,500	РТ РТ РТ <b>СНЕСКЕД</b>	VB VB VB APPROVED	28/04/2023 13/01/2023 13/01/2023 21/09/2022 DATE DATE Survey on
	E D C B A REVISION SCALE: 1 O 5 Mapping rep behalf of HM Contains OS	NC RH NC NC NC <b>DRAWN</b> :2,500	PT PT PT CHECKED	VB VB VB APPROVED	28/04/2023 13/01/2023 13/01/2023 21/09/2022 DATE etres Survey on se right 2023
all Manor	E D C B A REVISION SCALE: 1 O 5 Mapping rep behalf of HM Contains OS	NC RH NC NC NC <b>DRAWN</b> :2,500	PT PT PT CHECKED	VB VB VB APPROVED	28/04/2023 13/01/2023 13/01/2023 21/09/2022 DATE etres Survey on se right 2023
all Manor	E D C B A REVISION SCALE: 1 O 5 Mapping rep behalf of HM Contains OS	NC RH NC NC NC <b>DRAWN</b> :2,500	PT PT PT CHECKED	VB VB VB APPROVED	28/04/2023 13/01/2023 13/01/2023 21/09/2022 DATE etres Survey on se right 2023
all Manor	E D C B A REVISION SCALE: 1 O 5 Mapping rep behalf of HM Contains OS	NC RH NC NC NC <b>DRAWN</b> :2,500	PT PT PT CHECKED	VB VB VB APPROVED	28/04/2023 13/01/2023 13/01/2023 21/09/2022 DATE etres Survey on se right 2023
all Manor	E D C B A REVISION SCALE: 1 O O SCALE: 1 O Mapping rep behalf of HM Contains OS H V PROJECT TITLE	NC RH NC NC NC DRAWN :2,500 50 10 50 10 Foduced by p SO data © Crow	PT PT PT CHECKED	VB VB VB APPROVED	28/04/2023 13/01/2023 13/01/2023 21/09/2022 DATE etres Survey on se right 2023 Vest
all Manor	E D C B A REVISION SCALE: 1 O O SCALE: 1 O Mapping rep behalf of HM Contains OS H V PROJECT TITLE	NC RH NC NC NC DRAWN :2,500 50 10 50 10 Foduced by p SO data © Crow	PT PT PT CHECKED	VB VB VB APPROVED	28/04/2023 13/01/2023 13/01/2023 21/09/2022 DATE etres Survey on se right 2023 Vest
all Manor	E D C B A REVISION SCALE: 1 O O SCALE: 1 O Mapping rep behalf of HM Contains OS H V PROJECT TITLE	NC RH NC NC NC <b>DRAWN</b> :2,500	PT PT PT CHECKED	VB VB VB APPROVED	28/04/2023 13/01/2023 13/01/2023 21/09/2022 DATE etres Survey on se right 2023 Vest
	E D C B A REVISION SCALE: 1 O O SCALE: 1 O Mapping rep behalf of HM Contains OS H V PROJECT TITLE	NC RH NC NC NC <b>DRAWN</b> :2,500	PT PT PT CHECKED	VB VB VB APPROVED	28/04/2023 13/01/2023 13/01/2023 21/09/2022 DATE etres Survey on se right 2023 Vest
all Manor	E D C B A REVISION SCALE: 1 O O SCALE: 1 O Mapping rep behalf of HM Contains OS Hyvr PROJECT TITLE Hy DRAWING TITLE	NC RH NC NC NC <b>DRAWN</b> :2,500 0 10 roduced by r SO data © Crov	PT PT PT CHECKED	VB VB VB APPROVED	28/04/2023 13/01/2023 13/01/2023 21/09/2022 DATE etres Survey on se right 2023 Vest de
	E D C B A REVISION SCALE: 1 O O SCALE: 1 O Mapping rep behalf of HM Contains OS Hyvr PROJECT TITLE Hy DRAWING TITLE	NC RH NC NC NC <b>DRAWN</b> :2,500 0 10 roduced by r SO data © Crov	PT PT PT CHECKED	VB VB VB APPROVED	28/04/2023 13/01/2023 13/01/2023 21/09/2022 DATE etres Survey on se right 2023 Vest de
	E D C B A REVISION SCALE: 1 O O SCALE: 1 O Mapping rep behalf of HM Contains OS Hyvr PROJECT TITLE Hy DRAWING TITLE WORF		PT PT PT CHECKED	VB VB VB APPROVED	28/04/2023 13/01/2023 13/01/2023 21/09/2022 DATE etres Survey on se right 2023 Vest de 5(2)(j)
	E D C B A REVISION SCALE: 1 O O SCALE: 1 O Mapping rep behalf of HM Contains OS Hyvr PROJECT TITLE Hy DRAWING TITLE WORF			VB VB VB APPROVED	28/04/2023 13/01/2023 13/01/2023 21/09/2022 DATE etres Survey on se right 2023 Vest de 5(2)(j)
	E D C B A REVISION SCALE: 1 O O SCALE: 1 O Mapping rep behalf of HM Contains OS Hyvr PROJECT TITLE Hy DRAWING TITLE WORF	NC RH NC NC NC <b>DRAWN</b> :2,500 0 10 50 10 5	PT PT PT PT CHECKED	VB VB VB VB APPROVED	28/04/2023 13/01/2023 13/01/2023 21/09/2022 DATE etres Survey on se right 2023 Vest de 5(2)(j)
	E D C B A REVISION SCALE: 1 O O O O O O O O O O O O O O O O O O O	NC RH NC NC NC <b>DRAWN</b> :2,500 0 10 50 10 50 10 50 10 50 6 data © Crov		VB VB VB VB APPROVED	28/04/2023 13/01/2023 13/01/2023 21/09/2022 DATE etres Survey on se right 2023 Vest de 5(2)(j)
	E D C B A REVISION SCALE: 1 O O O O O O O O O O O O O O O O O O O	NC RH NC NC NC <b>DRAWN</b> :2,500 0 10 50 10 50 10 50 10 50 10 50 10 50 10 50 50 50 10 5		VB VB VB APPROVED	28/04/2023 13/01/2023 13/01/2023 21/09/2022 DATE Corvey on See right 2023 Vest de 5(2)(j) T
	E D C B A REVISION SCALE: 1 O O O O O O O O O O O O O O O O O O O	NC RH NC NC NC <b>DRAWN</b> :2,500 0 10 50 10 50 10 50 10 50 10 50 10 50 10 50 50 50 10 5	PT PT PT CHECKED O O O O O O O O O O O O O O O O O O O	VB VB VB APPROVED	28/04/2023 13/01/2023 13/01/2023 21/09/2022 DATE Corvey on See right 2023 Vest de 5(2)(j) T
	E D C B A REVISION SCALE: 1 O O O O O O O O O O O O O O O O O O O		PT PT PT PT CHECKED O O O O O O O O O O O O O O O O O O O		28/04/2023 13/01/2023 21/09/2022 DATE DATE Carvey on Se right 2023 Vest Cast
	E D C B A REVISION SCALE: 1 O O SCALE: 1 O O D C D D D D D D D D D D D D D D D D	NC RH NC NC NC <b>DRAWN</b> :2,500 0 10 50 10 50 10 50 10 50 10 50 10 50 10 50 50 50 10 50 50 50 50 50 50 50 50 50 50 50 50 50 50 50 50 5	PT PT PT PT CHECKED O O O O O O O O O O O O O O O O O O O		28/04/2023 13/01/2023 13/01/2023 21/09/2022 DATE CATE CALONE 7
	E D C B A REVISION SCALE: 1 O O O O O O O O O O O O O O O O O O O		PT PT PT PT CHECKED O O O O O O O O O O O O O O O O O O O		28/04/2023 13/01/2023 21/09/2022 DATE DATE Carvey on Se right 2023 Vest Cast
	E D C B A REVISION SCALE: 1 0 5 Mapping rep behalf of HM Contains OS Mapping rep behalf of HM Contains OS Mapping rep behalf of HM Contains OS DRAWING TITLI WOR A DRAWING TITLI WOR A DRAWING STAT	NC RH NC NC NC DRAWN :2,500 0 10 0 10 0 10 0 10 0 10 0 10 0 10 0	PT PT PT CHECKED	VB VB VB APPROVED APPROVED CO CO CO CO CO CO CO CO CO CO CO CO CO	28/04/2023 13/01/2023 13/01/2023 21/09/2022 DATE CATE
	E D C B A REVISION SCALE: 1 O 5 Mapping rep behalf of HM Contains OS Mapping rep behalf of HM Contains OS Mapping rep behalf of HM Contains OS DRAWING TITLE WORL AI DRAWING STAT FINAL FOR AI	NC RH NC NC NC DRAWN :2,500 0 10 50 100 10 50 10 50 10 50 10 50 10 50 10 50 10 50 10	PT PT PT CHECKED	VB VB VB APPROVED APPROVED CO CO CO CO CO CO CO CO CO CO CO CO CO	28/04/2023 13/01/2023 13/01/2023 21/09/2022 DATE CATE
	E D C B A REVISION SCALE: 1 0 5 Mapping rep behalf of HM Contains OS Mapping rep behalf of HM Contains OS	NC RH NC NC NC DRAWN :2,500 0 10 0 10 0 10 0 10 0 10 0 10 0 10 0	PT PT PT CHECKED O O O O O O O O O O O O O O O O O O O	VB VB VB APPROVED APPROVED CO CO CO CO CO CO CO CO CO CO CO CO CO	28/04/2023 13/01/2023 13/01/2023 21/09/2022 DATE CATE
	E D C B A REVISION SCALE: 1 0 5 Mapping rep behalf of HM Contains OS Mapping rep behalf of HM Contains OS	NC RH NC NC NC DRAWN :2,500 0 10 0 10 0 10 0 10 0 10 0 10 0 10 0	PT PT PT CHECKED	VB VB VB APPROVED APPROVED CO CO CO CO CO CO CO CO CO CO CO CO CO	28/04/2023 13/01/2023 13/01/2023 21/09/2022 DATE CATE



	Work No. 29A - Temporary Working Area						
	Work No. 30 - Carbon Dioxide Pipeline Works						
/	Work No. 30A - Temporary Logistics and Construction Compound						
	Work No. 30B - Permanent Access						
	Wc	rk No. 30C	- Permanent	Access			
A A A A A A A A A A A A A A A A A A A		glish/Welsh	Border				
$\rightarrow$							
22.4m							
	н	RH	PT	VB	25/08/2023		
	G	RH	PT	VB	26/06/2023		
	F	RH	PT	VB	15/06/2023		
GREENLANE	E	NC	PT	VB	18/05/2023		
$X \sim A$	D	RH	PT	VB	28/04/2023		
	С	NC	PT	VB	13/01/2023		
	В	NC	PT	VB	13/01/2023		
	A	NC	PT	VB	21/09/2022		
	REVISION	DRAWN	CHECKED	APPROVE			
		DRAWN	CHECKED	APPROVE			
	SCALE 1.	2 500					
5	SCALE: 1:	2,500					
Latera Area			0	200			
Sansa Ang Pa	SCALE: 1:2 0 5(		0	200	letres		
Summary and	0 50	) 10					
Satisva		) 10 oduced by					
	0 50	) 10 oduced by p O	permission of	Ordnance	Survey on		
S	0 50 Mapping repro- behalf of HMS	) 10 oduced by p O	permission of	Ordnance	Survey on		
C.	0 50 Mapping repro- behalf of HMS Contains OS o	) 10 oduced by O lata © Crow	permission of wn Copyright	Ordnance and databa	Survey on ase right 2023		
	0 50 Mapping repro- behalf of HMS Contains OS o	) 10 oduced by O lata © Crow	permission of wn Copyright	Ordnance and databa	Survey on		
	0 50 Mapping repro- behalf of HMS Contains OS of	) 10 oduced by O lata © Crow	permission of wn Copyright	Ordnance and databa	Survey on ase right 2023		
	0 50 Mapping reprobehalf of HMS Contains OS of Hyr PROJECT TITLE	) 10 oduced by p o lata © Crow	permission of wn Copyright	Ordnance and databa	Survey on ase right 2023		
	0 50 Mapping reprobehalf of HMS Contains OS of Hyr	) 10 oduced by oduced by oduce	permission of wn Copyright <b>Nor</b> arbon	Ordnance and databa th V Diox	Survey on ase right 2023		
	0 50 Mapping repro- behalf of HMS Contains OS of Hyl PROJECT TITLE Hyl	) 10 oduced by oduced by oduce	permission of wn Copyright	Ordnance and databa th V Diox	Survey on ase right 2023		
	0 50 Mapping repro- behalf of HMS Contains OS of PROJECT TITLE Hyl DRAWING TITLE	) 10 oduced by p oduced by p	permission of wn Copyright <b>Nor</b> arbon eline D	ordnance and databa th V Diox	Survey on ase right 2023 <b>Vest</b> ide		
	0 50 Mapping repro- behalf of HMS Contains OS of PROJECT TITLE Hyl DRAWING TITLE WORK	) 10 oduced by oduced by oduce	permission of wn Copyright <b>Nor</b> arbon eline C	Tionx	Survey on ase right 2023 <b>Vest</b> ide 5(2)(j)		
	0 50 Mapping repro- behalf of HMS Contains OS of PROJECT TITLE Hyl DRAWING TITLE WORK	) 10 oduced by oduced by oduce	permission of wn Copyright <b>Nor</b> arbon eline C	Tion and databa th V Diox Diox CO	Survey on ase right 2023 <b>Vest</b> ide 5(2)(j)		
	0 50 Mapping repro- behalf of HMS Contains OS of PROJECT TITLE Hyl DRAWING TITLE WORK	) 10 oduced by p oduced by p data © Crow data © Crow S PLAN PLICAT REFE	permission of wn Copyright <b>Nor</b> arbon eline C	Tion and databa th V Diox Diox CO ATION CUMEN D.2.4	Survey on ase right 2023 <b>Vest</b> ide 5(2)(j)		
	0 50 Mapping repro- behalf of HMS Contains OS of PROJECT TITLE Hyl DRAWING TITLE WORK	) 10 oduced by o data © Crow left Net C Pipe S PLAN PLICAT REFE S	permission of wn Copyright <b>Nor</b> arbon eline C N REGUL FION DO RENCE	Tion and databa th V Diox Diox CO ATION CUMEN D.2.4	Survey on ase right 2023 <b>Vest</b> ide 5(2)(j)		
	0 50 Mapping repro- behalf of HMS Contains OS of MODECT TITLE Hyl DRAWING TITLE WORK AP	) 10 oduced by o data © Crov let Net C Pipe S PLAN PLICAT REFE S s	Permission of wn Copyright <b>NOC</b> arbon eline C N REGUI FION DO RENCE SHEET 12	Ordnance and databa th V Diox Diox CO ATION CUMEN D.2.4 2	Survey on ase right 2023 <b>Vest</b> ide 5(2)(j)		
	0 50 Mapping repro- behalf of HMS Contains OS of PROJECT TITLE Hyl DRAWING TITLE WORK AP DRAWING STATU FINAL FOR D DRAWN	D 10 D	Permission of wn Copyright <b>Nor</b> arbon eline C N REGUI FION DO RENCE SHEET 12 NATION - SUE	CUMEND.2.4	Survey on ase right 2023 <b>Nest</b> ide 5(2)(j) NT DEADLINE 7 AUTHORISED		
	0 50 Mapping repro- behalf of HMS Contains OS of MODECT TITLE Hyl DRAWING TITLE WORK AP DRAWING STATU FINAL FOR D	) 10 oduced by o data © Crov let Net C Pipe S PLAN PLICA REFE S s co EXAMIN	Permission of wn Copyright <b>Nor</b> arbon eline C N REGUI FION DO RENCE SHEET 12 NATION - SUE	CUMEND.2.4	Survey on ase right 2023 <b>Vest</b> ide 5(2)(j) NT		
	0 50 Mapping repro- behalf of HMS Contains OS of PROJECT TITLE Hyl DRAWING TITLE WORK AP DRAWING STATU FINAL FOR D DRAWING STATU FINAL FOR D DRAWN SCALE @ A1 SIZE	D 10 D	Permission of wn Copyright Nor arbon eline C N REGUI FION DO RENCE SHEET 12 NATION - SUE DATE	CUMEND.2.4	Survey on ase right 2023 <b>Nest</b> ide 5(2)(j) NT DEADLINE 7 AUTHORISED AV REVISION		
	0 50 Mapping reprobehalf of HMS Contains OS of PROJECT TITLE Hyl DRAWING TITLE WORK AP DRAWING STATU FINAL FOR D DRAWING STATU FINAL FOR D DRAWING STATU FINAL FOR D DRAWING STATU	D 10 D 10	Permission of wn Copyright <b>NOT</b> <b>arbon</b> eline C N REGUI FION DO RENCE SHEET 12 NATION - SUE	CUMEND.2.4	Survey on ase right 2023 <b>Nest</b> ide 5(2)(j) VT DEADLINE 7 AUTHORISED AV		
	0 50 Mapping repro- behalf of HMS Contains OS of PROJECT TITLE Hyl DRAWING TITLE WORK AP DRAWING STATU FINAL FOR D DRAWING STATU FINAL FOR D DRAWN SCALE @ A1 SIZE	D 10 D 10	Permission of wn Copyright Nor arbon eline C N REGUI FION DO RENCE SHEET 12 NATION - SUE DATE	CUMEND.2.4	Survey on ase right 2023 <b>Nest</b> ide 5(2)(j) VT DEADLINE 7 AUTHORISED AV REVISION		
	0 50 Mapping repro- behalf of HMS Contains OS of PROJECT TITLE Hyl DRAWING TITLE WORK AP DRAWING STATU FINAL FOR D DRAWING STATU FINAL FOR D DRAWING STATU FINAL FOR D DRAWING STATU FINAL FOR D DRAWING NUMB	D 10 D	Permission of wn Copyright Nor arbon eline C N REGUI FION DO RENCE SHEET 12 NATION - SUE DATE	Cordnance and databa and databa and databa and cataba	Survey on ase right 2023 <b>Nest</b> ide 5(2)(j) VT DEADLINE 7 AUTHORISED AV REVISION H		
	0 50 Mapping repro- behalf of HMS Contains OS of PROJECT TITLE Hyl DRAWING TITLE WORK AP DRAWING STATU FINAL FOR D DRAWING STATU FINAL FOR D DRAWING STATU FINAL FOR D DRAWING STATU FINAL FOR D DRAWING NUMB	D 10 D	Permission of wn Copyright Nor arbon eline C N REGUI FION DO RENCE SHEET 12 NATION - SUE DATE 25/08	Cordnance and databa and databa and databa and cataba	Survey on ase right 2023 <b>Nest</b> ide 5(2)(j) VT DEADLINE 7 AUTHORISED AV REVISION H		
	0 50 Mapping repro- behalf of HMS Contains OS of PROJECT TITLE Hyl DRAWING TITLE WORK AP DRAWING STATU FINAL FOR D DRAWING STATU FINAL FOR D DRAWING STATU FINAL FOR D DRAWING STATU FINAL FOR D DRAWING NUMB	D 10 D	Permission of wn Copyright Nor arbon eline C N REGUI FION DO RENCE SHEET 12 NATION - SUE DATE 25/08	Cordnance and databa and databa and databa and cataba	Survey on ase right 2023 <b>Nest</b> ide 5(2)(j) VT DEADLINE 7 AUTHORISED AV REVISION H		

-	

Servio

dits: Contains: OS data © and database right 2020
Order Limits
Work No. 28 - Carbon Dioxide Pipeline Works
Work No. 28C - Permanent Access
Work No. 29 - Carbon Dioxide Pipeline Works
Work No. 29A - Temporary Working Area
Work No. 30 - Carbon Dioxide Pipeline Works
Work No. 30A - Temporary Logistics and Construction Compound
Work No. 30B - Permanent Access
Work No. 30C - Permanent Access
 English/Welsh Border

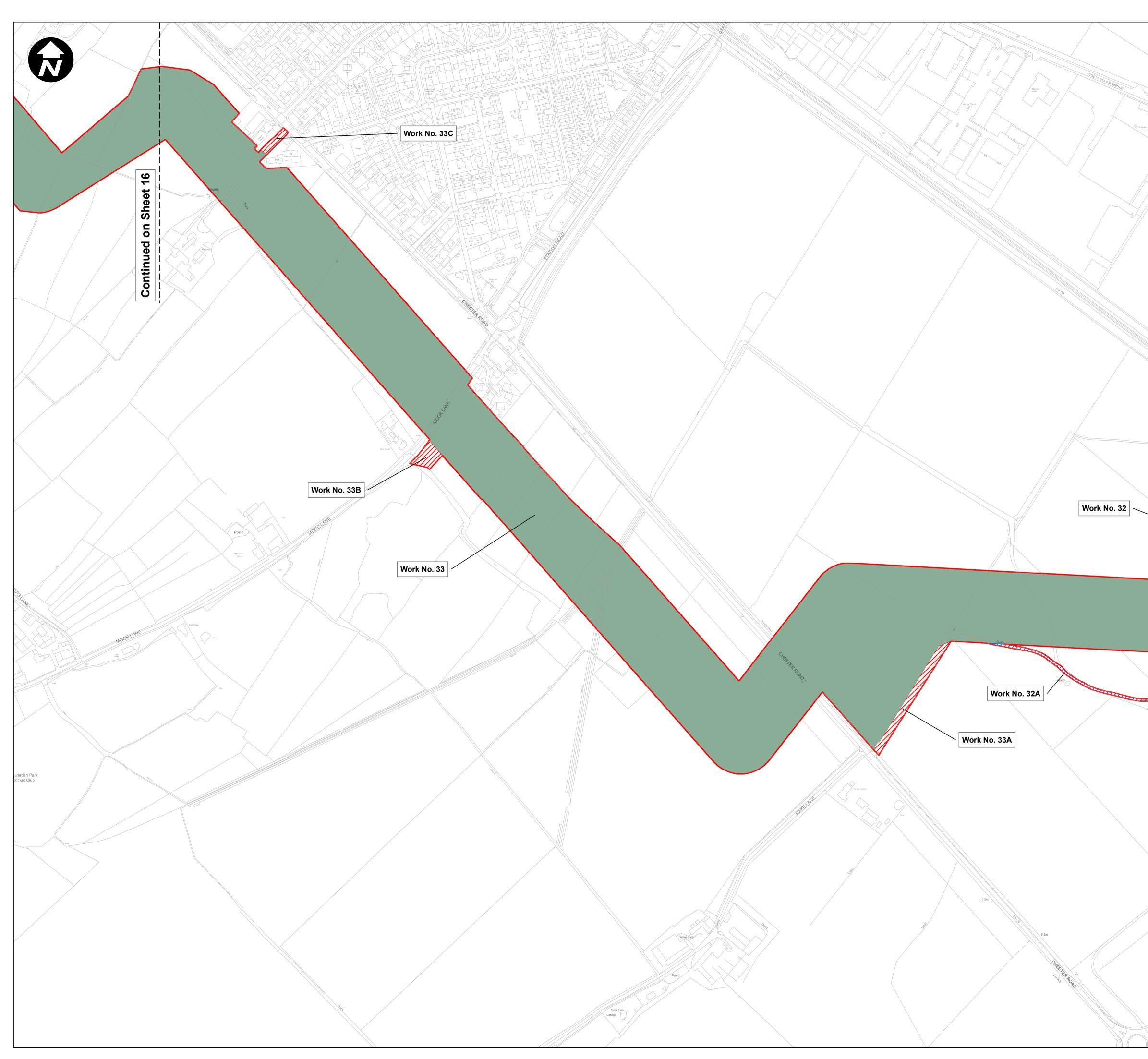
Caerwys Y Fflin	A5117	A41
1	Cei Connah / Connah'S Quay	⇔ M53 A5116
ALL THE	o Shotton	A56 Chester
Layer Credits: Contains OS data ©	Bwd8/ Buckley	1:35
Order Limits		



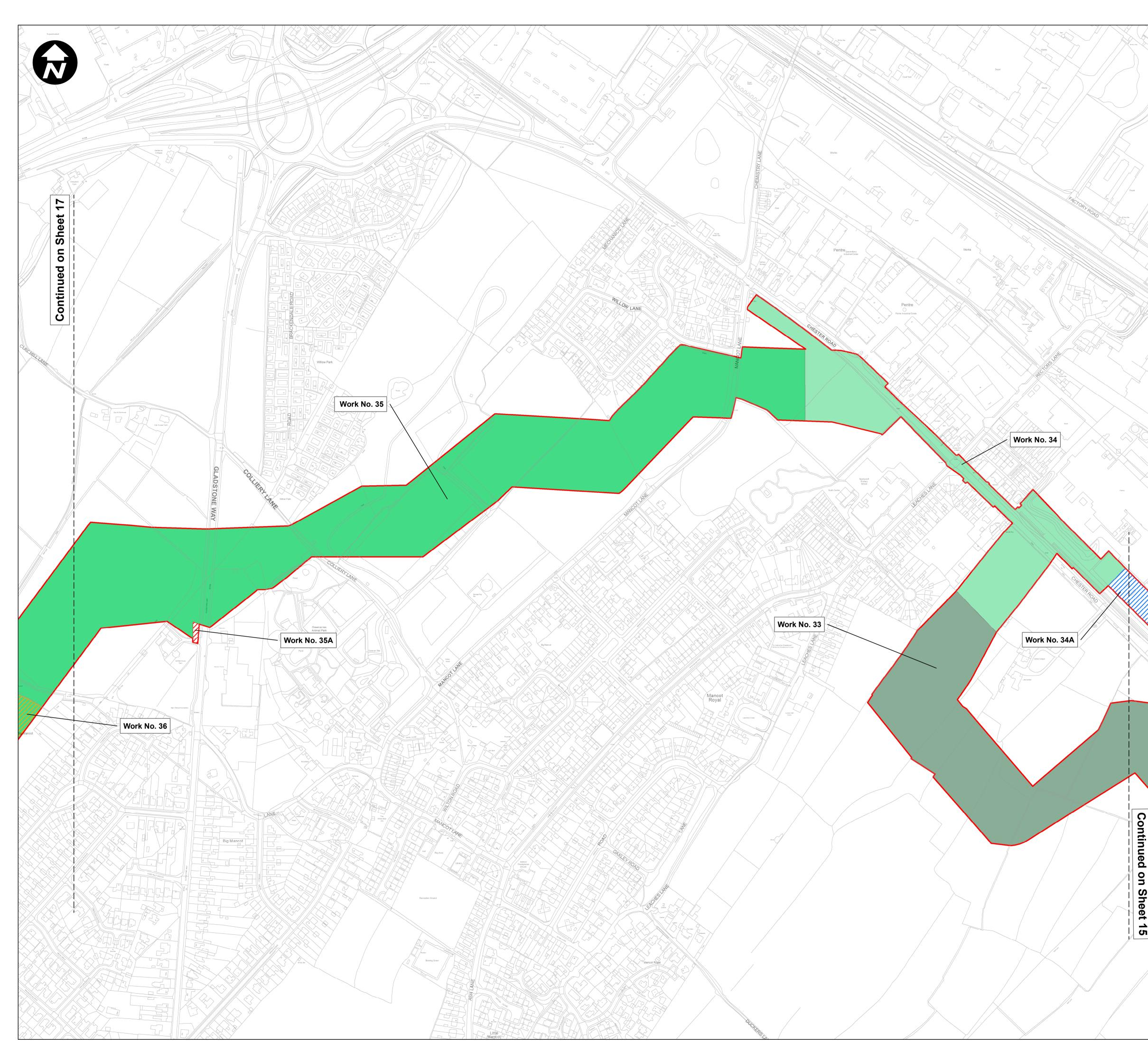
h Chann	e) West Kirt	A552	ASE	62 A5300
	Vild Road		A41 A561	
statyn	Nina Road	XSLA	Bebington	+
2 77	and the second	Héswall	of lenne	frand
	A si	Neston	The	
A55	Treffynnon / Holywell		A550 Elle Port	smeret
Caerwys		Y Fflint	AX	
Story	2. 100	Cei Conn	A5117 A41	M53
	L) D	Connah'S	QuayA5116	A56
	12 C	A494		hester
	Contains OS data ©	Bwde	A55	
Crown Copyright and		A STATE	in M.	:350,000
	Order Limits			
١	Nork No. 30 -	Carbon Dioxi	de Pipeline W	/orks
	Nork No. 30C	- Permanent	Access	
	Nork No. 30D	- Temporary	Logistics and	
	Construction C	Compound		
1	Nork No. 30E	- Temporary /	Access	
		· · · · · · · · · · · · · · · · · · ·		
۱	Work No. 31 -	Carbon Dioxi	de Pipeline W	/orks
Н	RH	PT	VB	25/08/2023
G	RH	PT	VB	
				26/06/2023
F	RH	PT	VB	15/06/2023
F		PT	VB	18/05/2023
E	NC	PT	VB	18/05/2023
E		PT PT	VB VB	18/05/2023 28/04/2023
	NC			
D	NC RH NC	PT PT	VB VB	28/04/2023 13/01/2023
D	NC RH	PT	VB	28/04/2023
D	NC RH NC	PT PT	VB VB	28/04/2023 13/01/2023
D C B A	NC RH NC NC NC	PT PT PT PT	VB VB VB VB	28/04/2023 13/01/2023 13/01/2023 21/09/2022
D C B A REVISION	NC RH NC NC NC DRAWN	PT PT PT	VB VB VB	28/04/2023 13/01/2023 13/01/2023
D C B A	NC RH NC NC NC DRAWN	PT PT PT PT	VB VB VB VB	28/04/2023 13/01/2023 13/01/2023 21/09/2022
D C B A REVISION	NC RH NC NC NC DRAWN	PT PT PT PT	VB VB VB VB	28/04/2023 13/01/2023 13/01/2023 21/09/2022
D C B A REVISION	NC           RH           NC           NC           NC           1:2,500	РТ РТ РТ <b>СНЕСКЕД</b>	VB         VB         VB         VB         APPROVED	28/04/2023 13/01/2023 13/01/2023 21/09/2022
D C B A REVISION	NC RH NC NC NC DRAWN	РТ РТ РТ <b>СНЕСКЕД</b>	VB VB VB APPROVED	28/04/2023 13/01/2023 13/01/2023 21/09/2022 DATE
D C B A REVISION	NC           RH           NC           NC           NC           1:2,500	РТ РТ РТ <b>СНЕСКЕД</b>	VB VB VB APPROVED	28/04/2023 13/01/2023 13/01/2023 21/09/2022
D C B A REVISION SCALE: 7	NC RH NC NC DRAWN 1:2,500	РТ РТ РТ <b>СНЕСКЕД</b>	VB VB VB APPROVED	28/04/2023 13/01/2023 13/01/2023 21/09/2022 DATE
D C B A REVISION SCALE: 7	NC         RH         NC         NC         DRAWN         1:2,500         50       10         produced by pr	РТ РТ РТ <b>СНЕСКЕД</b>	VB VB VB APPROVED	28/04/2023 13/01/2023 13/01/2023 21/09/2022 DATE
D C B A REVISION SCALE: 7 O	NC           RH           NC           NC           NC           DRAWN           1:2,500           50         10           produced by MSO	PT PT PT CHECKED	VB VB VB APPROVED	28/04/2023 13/01/2023 13/01/2023 21/09/2022 DATE etres
D C B A REVISION SCALE: 7 O	NC         RH         NC         NC         DRAWN         1:2,500         50       10         produced by	PT PT PT CHECKED	VB VB VB APPROVED	28/04/2023 13/01/2023 13/01/2023 21/09/2022 DATE etres
D C B A REVISION SCALE: 7 O	NC           RH           NC           NC           NC           DRAWN           1:2,500           50         10           produced by MSO	PT PT PT CHECKED	VB VB VB APPROVED	28/04/2023 13/01/2023 13/01/2023 21/09/2022 DATE etres
D C B A REVISION SCALE: 7 O Mapping rep behalf of HM Contains OS	NC RH NC NC DRAWN 1:2,500	PT PT PT CHECKED	VB VB VB VB APPROVED	28/04/2023 13/01/2023 13/01/2023 21/09/2022 DATE DATE Survey on se right 2023
D C B A REVISION SCALE: 7 O Mapping rep behalf of HM Contains OS	NC RH NC NC DRAWN 1:2,500	PT PT PT CHECKED	VB VB VB VB APPROVED	28/04/2023 13/01/2023 13/01/2023 21/09/2022 DATE DATE Survey on se right 2023
D C B A REVISION SCALE: 7 O Mapping rep behalf of HM Contains OS	NC           RH           NC           NC           NC           DRAWN           1:2,500           50         10           produced by MSO	PT PT PT CHECKED	VB VB VB VB APPROVED	28/04/2023 13/01/2023 13/01/2023 21/09/2022 DATE DATE Survey on se right 2023
D C B A REVISION SCALE: Mapping rep behalf of HM Contains OS	NC RH NC NC DRAWN 1:2,500 50 10 50 10 50 10 50 10 S data © Crow	PT PT PT CHECKED	VB VB VB VB APPROVED	28/04/2023 13/01/2023 13/01/2023 21/09/2022 DATE DATE Survey on se right 2023
D C B A REVISION SCALE: Mapping rep behalf of HM Contains OS	NC RH NC NC NC DRAWN 1:2,500 50 10 50 10 50 10 50 10 S data © Crov	PT PT PT CHECKED	VB VB VB APPROVED	28/04/2023 13/01/2023 13/01/2023 21/09/2022 DATE etres survey on se right 2023 Vest
D C B A REVISION SCALE: Mapping rep behalf of HM Contains OS	NC RH NC NC DRAWN 1:2,500 50 10 50 10 50 10 50 10 S data © Crow	PT PT PT CHECKED	VB VB VB APPROVED	28/04/2023 13/01/2023 13/01/2023 21/09/2022 DATE etres survey on se right 2023 Vest
D C B A REVISION SCALE: Mapping rep behalf of HM Contains OS	NC RH NC NC NC DRAWN 1:2,500 50 10 50 10 5	PT PT PT CHECKED	VB VB VB APPROVED	28/04/2023 13/01/2023 13/01/2023 21/09/2022 DATE etres survey on se right 2023 Vest
D C B A REVISION SCALE: Mapping rep behalf of HM Contains OS	NC RH NC NC NC DRAWN 1:2,500 50 10 50 10 5	PT PT PT CHECKED	VB VB VB APPROVED	28/04/2023 13/01/2023 13/01/2023 21/09/2022 DATE etres survey on se right 2023 Vest
D C B A REVISION SCALE: 7 O Mapping rep behalf of HM Contains OS PROJECT TITL HY	NC RH NC NC NC DRAWN 1:2,500 50 10 50 10 5	PT PT PT CHECKED	VB VB VB APPROVED	28/04/2023 13/01/2023 13/01/2023 21/09/2022 DATE etres Survey on se right 2023 Vest de
D C B A REVISION SCALE: Mapping rep behalf of HM Contains OS PROJECT TITL HY DRAWING TITL	NC RH NC NC NC DRAWN 1:2,500 50 10 50 10 5		VB VB VB APPROVED	28/04/2023 13/01/2023 13/01/2023 21/09/2022 DATE Convey on Se right 2023 Vest de 5(2)(j)
D C B A REVISION SCALE: Mapping rep behalf of HM Contains OS PROJECT TITL HY DRAWING TITL	NC RH NC NC NC DRAWN 1:2,500 50 10 50 10 5		VB VB VB APPROVED	28/04/2023 13/01/2023 13/01/2023 21/09/2022 DATE Convey on Se right 2023 Vest de 5(2)(j)
D C B A REVISION SCALE: Mapping rep behalf of HM Contains OS PROJECT TITL HY DRAWING TITL	NC         RH         NC         NC         NC         DRAWN         1:2,500         50       10         50       10         50       10         produced by MSO       S         S data © Crow       S         ME       Net C         MSO       Pipe         KS PLAN       PPLICA		VB VB VB APPROVED COrdnance S and databas th V Dioxic CON	28/04/2023 13/01/2023 13/01/2023 21/09/2022 DATE Convey on Se right 2023 Vest de 5(2)(j)
D C B A REVISION SCALE: Mapping rep behalf of HM Contains OS PROJECT TITL HY DRAWING TITL	NC RH NC NC NC DRAWN 1:2,500 50 10 50 10 50 10 50 10 50 10 50 Crow S data © Crow S data © Crow S data © Crow	PT PT PT PT CHECKED	VB VB VB VB APPROVED 200 200 Me CORMANCE CONTRACTOR CONTRACTOR CUMEN D.2.4	28/04/2023 13/01/2023 13/01/2023 21/09/2022 DATE Convey on Se right 2023 Vest de 5(2)(j)
D C B A REVISION SCALE: Mapping rep behalf of HM Contains OS PROJECT TITL HY DRAWING TITL	NC RH NC NC NC DRAWN 1:2,500 50 10 50 10 50 10 50 10 50 10 50 Crow S data © Crow S data © Crow S data © Crow		VB VB VB VB APPROVED 200 200 Me CORMANCE CONTRACTOR CONTRACTOR CUMEN D.2.4	28/04/2023 13/01/2023 13/01/2023 21/09/2022 DATE Convey on Se right 2023 Vest de 5(2)(j)
D C B A REVISION SCALE: 7 O Contains O Contains O Contains O DRAWING TITL WOR A	NC RH NC NC NC DRAWN 1:2,500 50 10 50 10 50 10 50 10 50 Crow S data © Crow NC S data © Crow SO S data © Crow	PT PT PT PT CHECKED 0	VB VB VB VB APPROVED	28/04/2023 13/01/2023 21/09/2022 DATE etres Survey on se right 2023 Vest de 5(2)(j) T
D C B A REVISION SCALE: 0 C Mapping rep behalf of HM Contains OS PROJECT TITL HY DRAWING TITL WOR A	NC         RH         NC         NC         NC         DRAWN         1:2,500         50       10         produced by NSO         S data © Crow         Net C         Net C         Net C         Pipe         KS PLAN         PPLICA         REFE         S	PT PT PT PT CHECKED 0	VB VB VB VB APPROVED	28/04/2023 13/01/2023 21/09/2022 DATE etres Survey on se right 2023 Vest de 5(2)(j) T
D C B A REVISION SCALE: 0 C Mapping rep behalf of HM Contains OS PROJECT TITL HY DRAWING TITL WOR A	NC RH NC NC NC DRAWN 1:2,500 50 10 50 10 50 10 50 10 50 Crow S data © Crow NC S data © Crow SO S data © Crow	PT PT PT PT CHECKED O O O O O O O O O O O O O O O O O O O	VB VB VB APPROVED 200 200 200 Me <sup>7</sup> Ordnance S and databas Th V Dioxic COMEN DOCO	28/04/2023 13/01/2023 21/09/2022 DATE etres Survey on se right 2023 Vest de 5(2)(j) T
D C B A REVISION SCALE:	NC         RH         NC         NC         NC         NC         DRAWN         1:2,500         50       10         produced by NO         S data © Crow         NC         NC         NC         NC         NC         S data © Crow         NC	PT PT PT PT CHECKED	VB VB VB APPROVED 200 200 200 Me <sup>7</sup> Ordnance S and databas Th V Dioxic COMEN DOCO	28/04/2023 13/01/2023 21/09/2022 DATE DATE Survey on Se right 2023 Vest de 5(2)(j) T
D C B A REVISION SCALE: 7 O C Mapping rep behalf of HM Contains OS Mapping rep behalf of HM Contains OS DRAWING TITL WOR A DRAWING TITL WOR A	NC RH NC NC NC DRAWN 1:2,500 50 10 50 10 50 10 50 10 50 10 50 Crow NC S data © Crow NC S data © Crow NC S data © Crow NC S data © Crow	PT PT PT CHECKED		28/04/2023 13/01/2023 21/09/2022 DATE DATE Survey on Se right 2023 Vest Cost 5(2)(j) T
D C B A REVISION SCALE: O SCALE: Mapping rep behalf of HM Contains OS DRAWING TITL WOR A DRAWING TITL WOR A DRAWING STA FINAL FOR DRAWN BRH SCALE @ A1 S	NC RH NC NC NC DRAWN 1:2,500 50 10 50 50 10 5	PT PT PT CHECKED	VB VB VB APPROVED APPROVED CO CO CO CO CO CO CO CO CO CO CO CO CO	28/04/2023 13/01/2023 21/09/2022 DATE DATE Carvey on Se right 2023 Vest Cost
D C B A REVISION SCALE: O C Mapping rep behalf of HM Contains OS DRAWING TITL WOR A DRAWING TITL WOR A DRAWING STA FINAL FOR A	NC RH NC NC NC DRAWN 1:2,500 50 10 50 50 10 5	PT PT PT CHECKED	VB VB VB APPROVED APPROVED CO CO CO CO CO CO CO CO CO CO CO CO CO	28/04/2023 13/01/2023 21/09/2022 DATE DATE Survey on Se right 2023 Vest Cost 5(2)(j) T
D C B A REVISION SCALE: O SCALE: Mapping rep behalf of HM Contains OS Mapping rep behalf of HM Contains OS DRAWING TITL WOR A DRAWING TITL WOR A DRAWING STA FINAL FOR A	NC         RH         NC         NC         NC         NC         NC         DRAWN         1:2,500         50       10         produced by NSO         S data © Crow         NC         NC         NC         TORAWN         1:2,500         50       10         Produced by NSO         S data © Crow         NC       Pipe         KS PLAN         PPLICAT         REFE         SOO         STUS         CHECKEE         PT         SIZE         500	PT PT PT CHECKED	VB VB VB APPROVED APPROVED CO CO CO CO CO CO CO CO CO CO CO CO CO	28/04/2023 13/01/2023 21/09/2022 DATE DATE Carvey on Se right 2023 Vest Cost
D C B A REVISION SCALE: O SCALE: Mapping rep behalf of HM Contains O Contains O PROJECT TITL HY DRAWING TITL WOR A DRAWING STA FINAL FOR A DRAWING STA FINAL FOR A	NC         RH         NC         NC         NC         NC         DRAWN         1:2,500         50       10         50       10         produced by NSO         S data © Crow         NC         NC         S data © Crow         NC         NC         NC         NC         NC         S data © Crow         NC         NC         NC         S data © Crow         NC         NC         NC         S data © Crow         NC         NC <th>PT PT PT CHECKED</th> <th>VB VB VB APPROVED APPROVED CO CO CO ME CORDANE ATION ( CUMEN D.2.4 3 MITTED AT D CUMEN D.2.4 3</th> <th>28/04/2023 13/01/2023 21/09/2022 DATE CATE</th>	PT PT PT CHECKED	VB VB VB APPROVED APPROVED CO CO CO ME CORDANE ATION ( CUMEN D.2.4 3 MITTED AT D CUMEN D.2.4 3	28/04/2023 13/01/2023 21/09/2022 DATE CATE
D C B A REVISION SCALE: O SCALE: Mapping rep behalf of HM Contains O Contains O PROJECT TITL HY DRAWING TITL WOR A DRAWING STA FINAL FOR A DRAWING STA FINAL FOR A	NC         RH         NC         NC         NC         NC         NC         DRAWN         1:2,500         50       10         produced by NSO         S data © Crow         NC         NC         NC         TORAWN         1:2,500         50       10         Produced by NSO         S data © Crow         NC       Pipe         KS PLAN         PPLICAT         REFE         SOO         STUS         CHECKEE         PT         SIZE         500	PT PT PT CHECKED	VB VB VB APPROVED APPROVED CO CO CO ME CORDANE ATION ( CUMEN D.2.4 3 MITTED AT D CUMEN D.2.4 3	28/04/2023 13/01/2023 21/09/2022 DATE CATE
D C B A REVISION SCALE: O SCALE: Mapping rep behalf of HM Contains O Contains O PROJECT TITL HY DRAWING TITL WOR A DRAWING STA FINAL FOR A DRAWING STA FINAL FOR A	NC         RH         NC         NC         NC         NC         DRAWN         1:2,500         50       10         50       10         produced by NSO         S data © Crow         NC         NC         S data © Crow         NC         NC         NC         NC         NC         S data © Crow         NC         NC         NC         S data © Crow         NC         NC         NC         S data © Crow         NC         NC <th>PT PT PT CHECKED</th> <th>VB VB VB APPROVED APPROVED CO CO CO ME CORDANE ATION ( CUMEN D.2.4 3 MITTED AT D CUMEN D.2.4 3</th> <th>28/04/2023 13/01/2023 21/09/2022 DATE CATE</th>	PT PT PT CHECKED	VB VB VB APPROVED APPROVED CO CO CO ME CORDANE ATION ( CUMEN D.2.4 3 MITTED AT D CUMEN D.2.4 3	28/04/2023 13/01/2023 21/09/2022 DATE CATE



	The Party	Den o	Heswall	53 Bebington	T
	A55	Treffynnon //Holywell	Neston	A550 Elle Por	smereM
	Caerwys		Y Filint	A5117 A41	
	X	2.3	Cei Conn Connah'S	ah/	M53
		TH	A494		A56 hester
	Service Layer Credits: Crown Copyright and d		Bwde/ Buckley	A55 1	:350,000
		)rder Limits			
			- Temporary	Logistics and	
Washinge		Construction C		_	
m House			- Temporary		
5.5m Woodlands Bur			- Temporary I	de Pipeline W	/orks
Cottage		Construction C			
Wood Farmhouse	×	Vork No. 31B	- Permanent	Access	
	v	Vork No. 31C	- Temporary	Working Area	
	V	Vork No. 32 -	Carbon Dioxi	de Pipeline W	/orks
et /	v v	Vork No. 32A	- Temporary /	Access	
	V	Vork No. 33 -	Carbon Dioxi	de Pipeline W	/orks
	Н	RH	PT	VB	25/08/2023
	G	RH	PT	VB	26/06/2023
	F E	RH NC	PT PT	VB VB	15/06/2023
		RH	PT	VB	18/05/2023 28/04/2023
	c	NC	PT	VB	13/01/2023
	В	NC	PT	VB	13/01/2023
	A	NC	PT	VB	21/09/2022
Mayn Low Water	REVISION	DRAWN	CHECKED	APPROVED	DATE
	SCALE: 1	:2,500			
	0 5	50 10	0	200	
					etres
	Mapping rep behalf of HN		permission of	f Ordnance S	urvey on
		-	wn Copyriaht	and databas	se right 2023
Megan High Water					
Pond	Hvľ	Vet	Nor	th V	Vest
	••7•				
					_
	Ну			Dioxi	de
		Pipe	eline C		
	drawing titl WOR		I REGUI	_ATION :	5(2)(i)
		PPLICA	FION DC	CUMEN	
			RENCE		
Pond	DRAWING STAT			т	
race			NATION - SUE	BMITTED AT D	EADLINE 7
		CHECKED			
	RH scale @ a1 si	IZE PT	DATE	VB	AV
	1:2,5			/2023	H
5.8m	DRAWING NUM				
	E	N070007	-D.2.4-WI	P-Sheet 1	4
	<u> </u>				

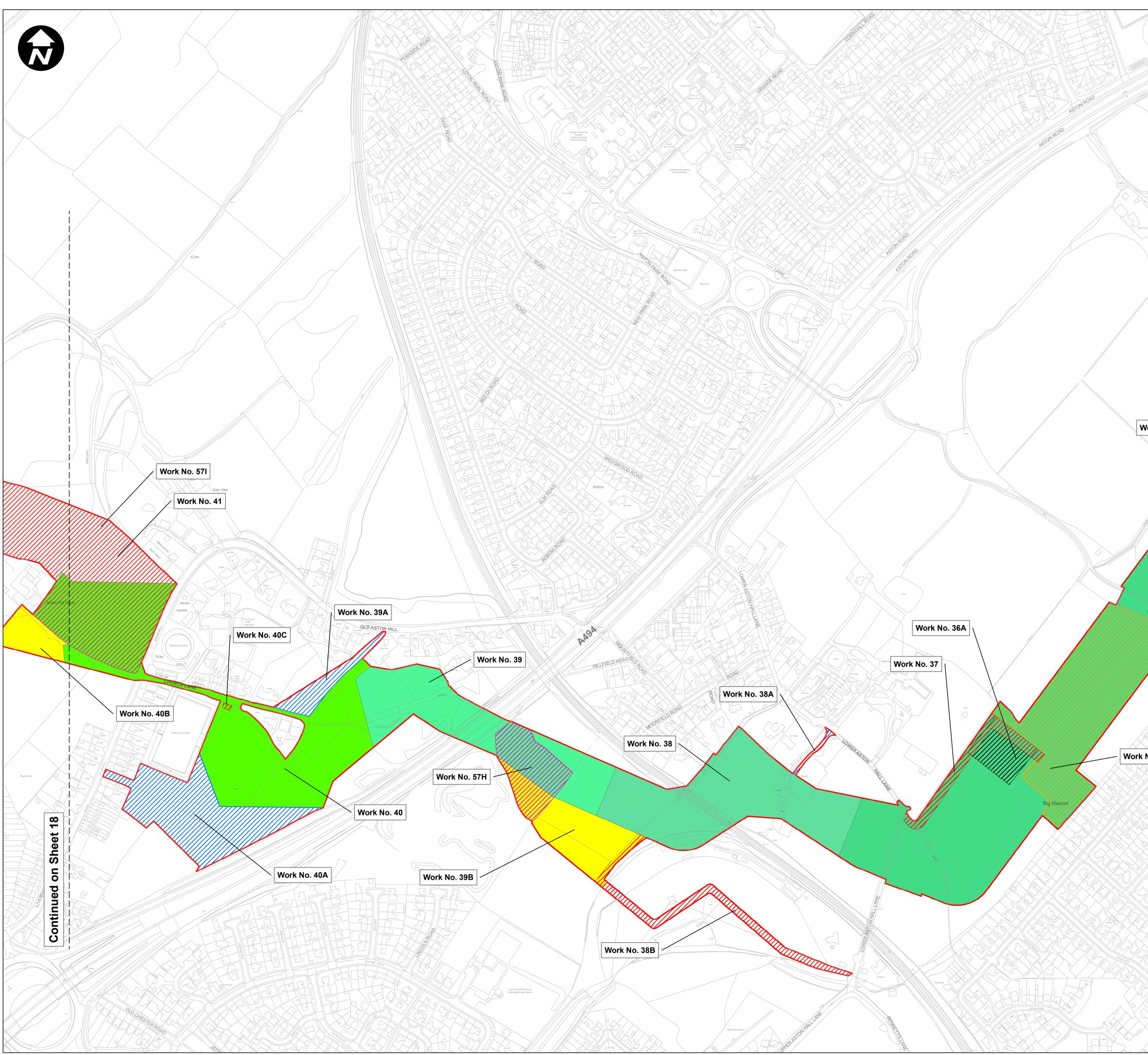


			Channe	West Kirb	The Party Pa	ASE	32 A5300
			statyn	lld Road	Heswall	A41 A561	+
		Contraction of the second seco			Neston	AN	grand M
	El Sub Sta	epot	A55 Caerwys	Treffynon /Holywell	Fflint	A550 Elle Port	smere
Sta	s -11 ZA		XX		Cei Conna	A5117 A41 ah / Quay A5116	M53
		Track		Iwydian	A494 Bwde/	<b>B</b>	A58 hester
	C		Service Layer Credits: ( Crown Copyright and da		Buckley	A55	:350,000
	Continued		c	order Limits			
	nue		N N	/ork No. 32 -	Carbon Dioxi	de Pipeline W	/orks
l	don				- Temporary A		, ,
	Sheet				- Permanent	de Pipeline W	Orks
	<b>_</b>				- Permanent		
	4				- Permanent		
I							
	Lizer						
			н	RH	PT	VB	25/08/2023
			G	RH	PT	VB	26/06/2023
			F	RH	PT PT	VB VB	15/06/2023 18/05/2023
			D	RH	PT	VB	28/04/2023
			С	NC	PT	VB	13/01/2023
			B	NC NC	PT PT	VB VB	13/01/2023
i				DRAWN	CHECKED		21/09/2022 DATE
			SCALE: 1				
	/		0 5	50 10	0	200	
					•		etres
			Mapping rep behalf of HM		permission of	<sup>-</sup> Ordnance S	urvey on
			Contains OS	data © Crov	wn Copyright	and databas	e right 2023
	\						
Ì			нуг	Net	Nor		Vest
			PROJECT TITLI				
			Ну			Dioxi	de
			DRAWING TITL	-	eline D		
			WORł	KS PLAN			
			A		RENCE	CUMEN D.2.4	1
				S	HEET 1	5	
		5.2m	DRAWING STAT FINAL FOR		NATION - SUE	MITTED AT D	EADLINE 7
		9.211		снескер		oved an	UTHORISED AV
		Color Order	RH scale@a1 si		DATE	v U	
			1:2,5 drawing num		25/08	/2023	Н
	$\cup \cap$				-D.2.4-WI	P-Sheet 1	5
56/1	Tanks					-	

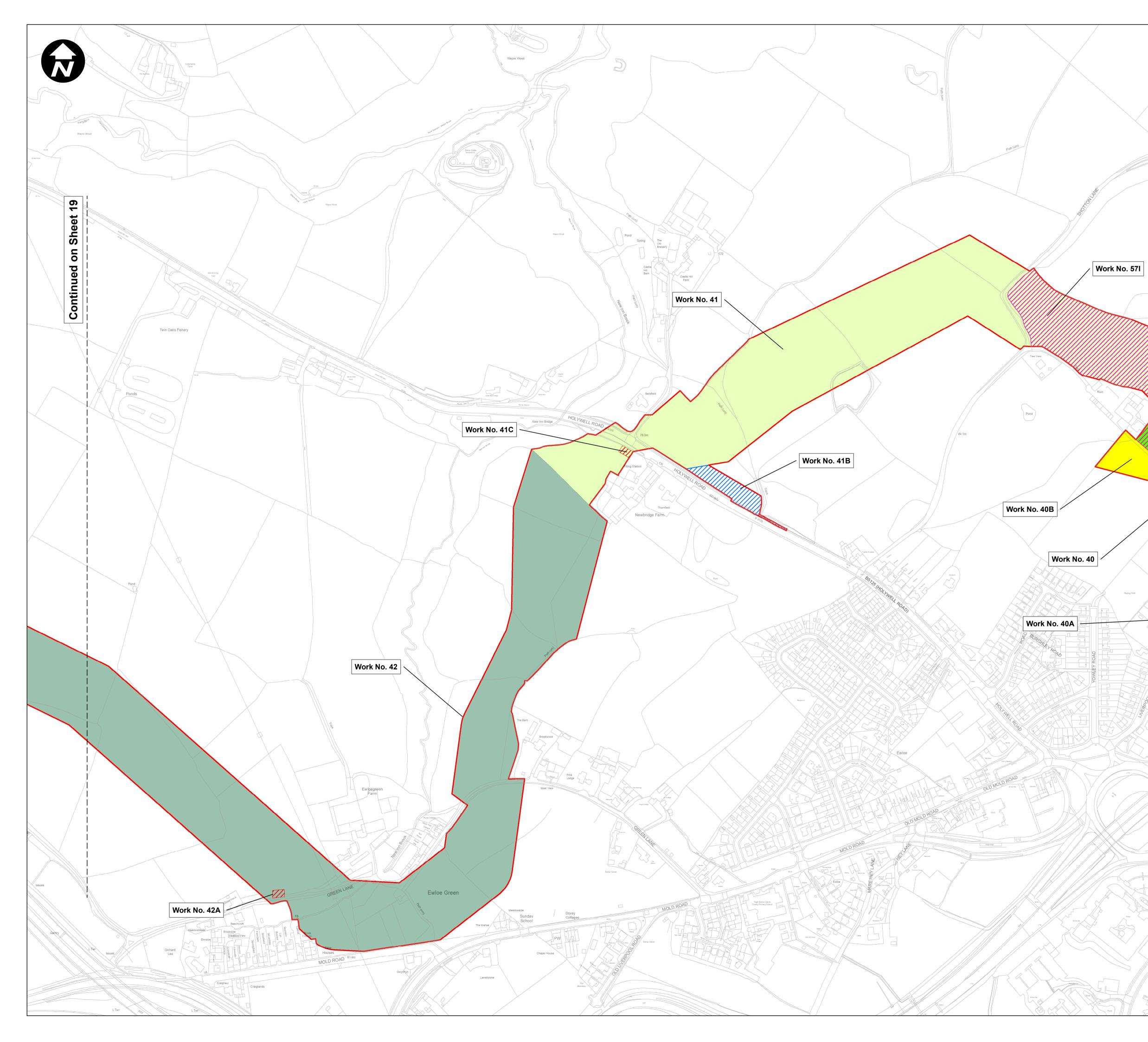


		DU			25/08/2023
056 05	н	RH	PT	VB	25/00/2025
	G	RH	PT	VB	26/06/2023
	F	RH	PT	VB	15/06/2023
	E	NC	PT	VB	18/05/2023
XII.	D	RH	PT	VB	28/04/2023
	с	NC	PT	VB	13/01/2023
	В	NC	PT	VB	13/01/2023
	A	NC	PT	VB	21/09/2022
۴ 🗡	REVISION	DRAWN	CHECKED	APPROVE	D DATE
	SCALE: 1	2,500			
		0 40	0	200	
XX/	0 5	0 10	U	200	letres
	Mapping repr		permission o	t Ordnance	Survey on
	Contains OS	data © Cro	wn Copyrigh	t and databa	ase right 2023
				_	
				_	
			Nor	_	
				_	
	PROJECT TITLE	let	Nor	th V	Vest
	PROJECT TITLE	<b>let</b> Net C	<b>Nor</b> arbon	<b>th V</b> Diox	Vest
Tuest	PROJECT TITLE	<b>let</b> Net C	Nor	<b>th V</b> Diox	Vest
Tat	PROJECT TITLE Hy DRAWING TITLE	<b>let</b> Net C Pipe	<b>Nor</b> arbon eline [	Diox	<b>Vest</b> ide
Test	PROJECT TITLE Hy DRAWING TITLE WORK	Net C Pipe	Nor arbon eline [	Diox DCO	Vest ide 5(2)(j)
Heat	PROJECT TITLE Hy DRAWING TITLE WORK	Net C Pipe	Nor arbon eline [	Diox Diox DCO	Vest ide 5(2)(j)
	PROJECT TITLE Hy DRAWING TITLE WORK	Net C Pipe	Nor arbon eline [ N REGU FION DC RENCE	Diox Diox DCO	Vest ide 5(2)(j)
	PROJECT TITLE Hy DRAWING TITLE WORK	Net C Pipe	Nor arbon eline [	Diox Diox DCO	Vest ide 5(2)(j)
	PROJECT TITLE Hy DRAWING TITLE WORK AF	<b>Vet C</b> <b>Pipe</b> S PLAN PLICA REFE	Nor arbon eline [ N REGU FION DC RENCE SHEET 1	Diox Diox DCO	Vest ide 5(2)(j)
	PROJECT TITLE Hy DRAWING TITLE WORK AF	<b>Vet C</b> <b>Pipe</b> S PLAN PLICA REFE	Nor arbon eline E	<b>Diox</b> <b>Diox</b> <b>DOCO</b>	Vest ide <sup>5(2)(j)</sup>
Het I	PROJECT TITLE Hy DRAWING TITLE WORK AF	<b>Vet C</b> <b>Pipe</b> S PLAN PLICA REFE	Nor arbon eline I N REGU N REGU FION DC RENCE SHEET 1	<b>Diox</b> <b>Diox</b> <b>DOCO</b>	Vest ide 5(2)(j) NT
	PROJECT TITLE Hy DRAWING TITLE WORK AF	S PLAN PLICA REFE S	Nor arbon eline [ N REGU FION DC RENCE HEET 1 NATION - SUR DATE	Diox Diox DCO LATION D.2.4 6 BMITTED AT ROVED VB	Vest ide 5(2)(j) NT DEADLINE 7 AUTHORISED AV REVISION
	PROJECT TITLE Hy DRAWING TITLE WORK AF DRAWING STATE FINAL FOR I DRAWN RH	Net C Pipe S PLAP PLICA REFE S DCO EXAMI	Nor arbon eline [ N REGU FION DC RENCE HEET 1 NATION - SUR DATE	Diox Diox DCO	Nest ide 5(2)(j) NT DEADLINE 7 AUTHORISED AV
	PROJECT TITLE Hy DRAWING TITLE WORK AF DRAWING STAT FINAL FOR I DRAWN RH SCALE @ A1 SIZ	S PLAN PLICA REFE S DCO EXAMIN CHECKER PT	Nor arbon eline [ N REGU FION DC RENCE HEET 1 NATION - SUR DATE	Diox Diox DCO LATION D.2.4 6 BMITTED AT ROVED VB	Vest ide 5(2)(j) NT DEADLINE 7 AUTHORISED AV REVISION
	PROJECT TITLE Hy DRAWING TITLE WORK AF DRAWING STATE FINAL FOR D DRAWING STATE FINAL FOR D DRAWING NUME	S PLAP PLICA REFE S DCO EXAMI CHECKEL PT 2E 00 3ER	Nor arbon eline [ N REGU FION DC RENCE HEET 1 NATION - SUR DATE	Diox Diox DCO LATION D.2.4 6 BMITTED AT ROVED VB	Vest ide 5(2)(j) VT DEADLINE 7 AUTHORISED AV REVISION H

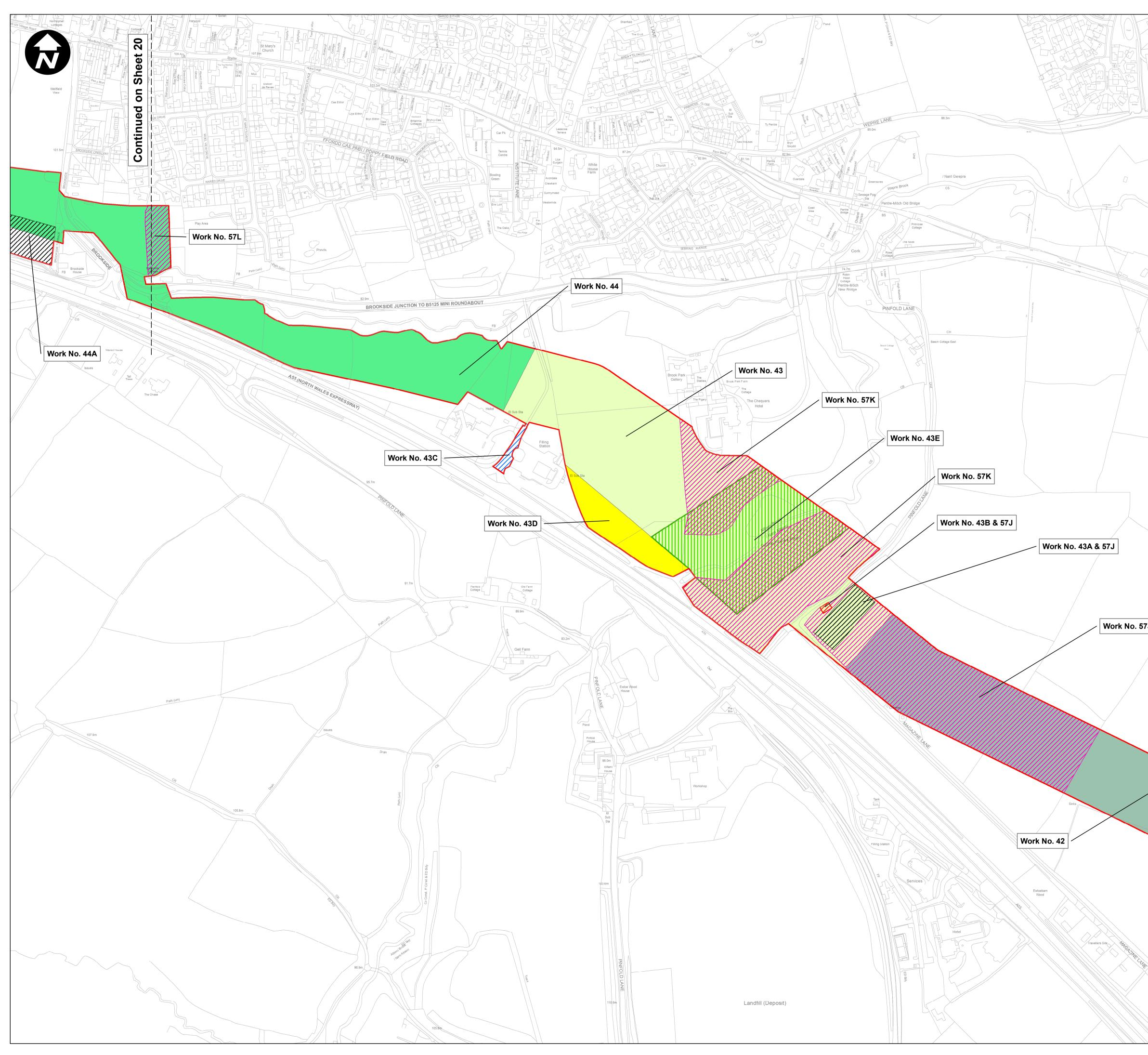
Cel connah' connah'SiQuay Asin Adad Cl w y d ha n Range Buckley Buckley Buckley Asin Asin Asin Asin Chester
dits: Contains OS data © A55 1:350,000 nd database right 2020
Order Limits
Work No. 33 - Carbon Dioxide Pipeline Works
Work No. 33C - Permanent Access
Work No. 34 - Carbon Dioxide Pipeline Works
Work No. 34A - Temporary Access
Work No. 35 - Carbon Dioxide Pipeline Works
Work No. 35A - Permanent Access
Work No. 36 - Aston Hill Block Valve Station



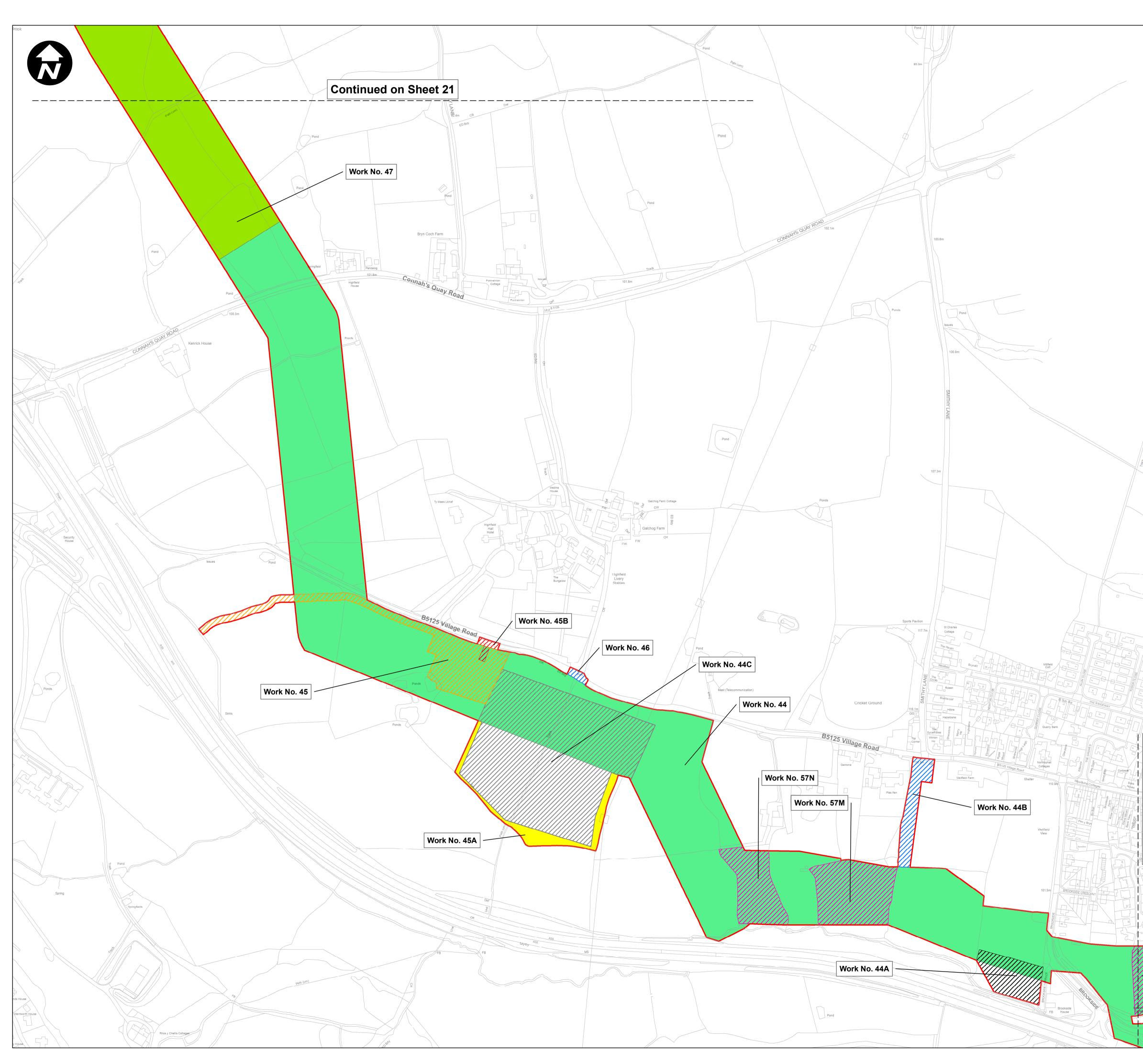
		Channe	West Kirb	A552	AS	62 A5300
		statyn	ld Road		A41 A561	
	MBH		and the second	Heswall	Bebington	torand
uning.		A55	Treffynnon //Holywell	Neston	A550 Elle Por	smere
	Pamybank FB Farm FB	Caerwys		Filint	A5117 A41	
		X		Cei Conn Connah'S	ah/	M53
	onti	in of	wydian	Bwde/		A56 A51
	ontinued		ontains OS data ©	Buckley	A55	:350,000
		Key:	ork No. 35 - C	arbon Dioxid	e Pipeline Wo	orks
	on S				k Valve Static	
	Sheet		ork No. 36A - nstruction Co	Temporary Lo	ogistics and	
	16			Permanent Ac	cess	
		Wa	ork No. 38 - C	arbon Dioxid	e Pipeline Wo	orks
CLAN-AMELICIANCE		wa	ork No. 38A -	Temporary A	ccess	
		Wa	ork No. 38B -	Permanent A	ccess	
	ina ina	Wa	ork No. 39 - C	arbon Dioxid	e Pipeline Wo	orks
	Cay-Hill Familyon	Wa	ork No. 39A -	Temporary A	ccess	
	Oryviti Pennose	Wa	ork No. 39B -	Temporary W	/orking	
					e Pipeline Wo	orks
				Temporary A		
				Temporary W Permanent A	-	
rk No. 35 🔍					e Pipeline Wo	orks
					al Mitigation A	
					l Mitigation A	
		Н	RH	PT	VB	25/08/2023
		G	RH	PT	VB	26/06/2023
		F E	RH NC	РТ  РТ	VB VB	15/06/2023 18/05/2023
		D	RH	PT	VB	28/04/2023
		с	NC	PT	VB	13/01/2023
		В	NC	PT	VB	13/01/2023
ound	10 <sup>00</sup>	A	NC	PT	VB	21/09/2022
		REVISION	DRAWN	CHECKED	APPROVED	DATE
		SCALE: 1	:2,500			
Section As		0 5	0 10	0	200	
	Y E S I			0		etres
		Mapping rep		permission of	f Ordnance S	urvey on
		Contains OS		vn Copyriaht	and databas	se right 2023
0. 36		Hv	Jet	Nor	Th V	Vest
0. 36		Hyl	let	Nor	th v	vest
<b>b. 36</b>		PROJECT TITLI				
p. 36		PROJECT TITLI	Net C	arbon	Dioxi	
<b>5.36</b>		PROJECT TITLI	Net C		Dioxi	
5. 36			Net C Pipe	arbon eline D	Dioxi DCO	de
). 36		PROJECT TITLE Hy DRAWING TITLE WORF	Net C Pipe S PLAN	arbon eline C N REGUI	Dioxi DCO LATION	<b>de</b> 5(2)(j)
<b>5.36</b>		PROJECT TITLE Hy DRAWING TITLE WORF	Net C Pipe (S PLAN PPLICAT REFE	arbon eline C N REGUI FION DC RENCE	Dioxi DCO LATION CUMEN D.2.4	<b>de</b> 5(2)(j)
5. 36		PROJECT TITLI Hy DRAWING TITLI WORI AI	Net C Pipe S PLAN PPLICAT REFE	arbon eline C N REGUI	Dioxi DCO LATION CUMEN D.2.4	<b>de</b> 5(2)(j)
D. 36		PROJECT TITLE Hy DRAWING TITLE WORF AI	Net C Pipe (S PLAN PPLICAT REFE S	arbon eline C N REGUI FION DC RENCE SHEET 1	Dioxi DCO LATION CUMEN D.2.4	<b>de</b> 5(2)(j) T
		PROJECT TITLE Hy DRAWING TITLE WORE AI DRAWING STAT FINAL FOR DRAWN	Net C Pipe S PLAN PLICAT REFE S DCO EXAMIN	AREGUI REGUI RENCE HEET 1	Dioxi DCO DCUMEN D.2.4 7 BMITTED AT D	de 5(2)(j) T DEADLINE 7 UTHORISED
		PROJECT TITLE Hy DRAWING TITLE WORE AI DRAWING STAT FINAL FOR DRAWN RH	Net C Pipe S PLAN PLICAT REFE S DCO EXAMIN	AREGUI NREGUI TION DC RENCE THEET 1	Dioxi DCO ATION CUMEN D.2.4 7	de 5(2)(j) T DEADLINE 7 UTHORISED AV
		PROJECT TITLE Hy DRAWING TITLE WORE AI DRAWING STAT FINAL FOR DRAWN	Net C Pipe S PLAN PLICAT REFE S DCO EXAMIN	AREGUI NREGUI NREGUI NATION DC RENCE HEET 1 NATION - SUE APPR DATE	Dioxi DCO DCUMEN D.2.4 7 BMITTED AT D	de 5(2)(j) T DEADLINE 7 UTHORISED
		PROJECT TITLE Hy DRAWING TITLE WORE AI DRAWING STAT FINAL FOR DRAWN RH SCALE @ A1 SI	Net C Pipe (S PLAN PLICAT REFE S DCO EXAMIN CHECKEE PT ZE 00	AREGUI NREGUI NREGUI NATION DC RENCE HEET 1 NATION - SUE APPR DATE	Dioxi DCO DCUMEN D.2.4 7 MITTED AT D VB	de 5(2)(j) T DEADLINE 7 UTHORISED AV REVISION



	Continued on Sheet 17	statyn A55 Caerwys Photo Caerwys Service Layer Credits: C Crown Copyright and da	Treffynnon Treffynnon Polywell Contains OS data © atabase right 2020 Arder Limits Vork No. 40 - Vork No. 40A	Carbon Dioxi	A41 A561 Bebington A50 Ello A5117 A41 A5117 A41 A5117 A41 A510 A55 A55	M53 A50 A51 Chester	
	Patr (un)	<ul> <li>Work No. 40B - Temporary Working Area</li> <li>Work No. 41 - Carbon Dioxide Pipeline Works</li> <li>Work No. 41B - Temporary Access</li> <li>Work No. 41C - Permanent Access</li> <li>Work No. 42 - Carbon Dioxide Pipeline Works</li> <li>Work No. 42A - Permanent Access</li> <li>Work No. 57I - Environmental Mitigation Area</li> </ul>					
		H	RH	PT	VB VB	25/08/2023 26/06/2023	
		F E D C B A	RH NC RH NC NC NC	PT PT PT PT PT PT	VB VB VB VB VB VB	15/06/2023 18/05/2023 28/04/2023 13/01/2023 13/01/2023 21/09/2022	
		Mapping rep behalf of HM Contains OS	roduced by p SO data © Crov	permission o wn Copyright	f Ordnance S	se right 2023	
		PROJECT TITLE Hy DRAWING TITLE WORF	Net C Pipe S PLAN	arbon eline C	Dioxi DCO LATION	5(2)(j)	
	CLD DEWINAT	DRAWING STAT FINAL FOR DRAWN RH SCALE @ A1 SI 1:2,5 DRAWING NUM	TUS DCO EXAMIN CHECKEE PT ZE 500	HEET 1	8 BMITTED AT D	DEADLINE 7 UTHORISED AV REVISION H	
La las				-D.2.4-WI	P-Sheet 1	8	



The Long		Chanhe	V West Kirb	A552	A41 A561	62 A5300
		statyn	ild Road	Heswall	Bebington	+
The Wegre Inn			La Carlo	Neston	53	grand
		A55	Treffy mon / Holywell		A550 Elle Por	esmere M
WEPRELANE		Caerwys		Filint	A5117 A41	> M53
				Cei Conn Connah'S Shotto	SiQuay A5116	A56 A51
	Contract of the second		Jwydian ange	Bwde Buckley	A.	Chester
		Service Layer Credits: Crown Copyright and d		A J	A55	:350,000
			order Limits			
		v	Vork No. 42 -	Carbon Dioxi	de Pipeline W	/orks
		V	Vork No. 43 -	Carbon Dioxi	de Pipeline W	/orks
Wegg	GHANNA CONTRACTOR		Vork No. 43A Construction C		orary Logistic	s and
broat				·	anent Access	3
Enter Wood		v		- Temporary		
		v	Vork No. 43D	- Temporary	Working Area	
837	Co		Vork No. 43E		ok Above-Gro	
	yntir		Vorks	0. 1 -		(
	Continued			Carbon Dioxi - Temporary I	de Pipeline W	/orks
	d on		Construction C			
		v	Vork No. 57J	- Environmen	tal Mitigation	Area
	Sheet	v	Vork No. 57K	- Environmer	ntal Mitigation	Area
		v V	Vork No. 57L	- Environmen	ital Mitigation	Area
					I	
	Ponds	H	RH RH	PT PT	VB VB	25/08/2023 26/06/2023
	Ponas	G	RH	PT	VB	15/06/2023
		E	NC	PT	VB	18/05/2023
		D	RH	PT	VB	28/04/2023
		С	NC	PT	VB	13/01/2023
		В	NC	PT	VB	13/01/2023
	 	A	NC	PT	VB	21/09/2022
57J	 	REVISION	DRAWN	CHECKED	APPROVED	DATE
$\square$		OUALL.	.2,000			
	   	0 5	50 10	0	200	- 4
						etres
	Pond	Mapping rep		permission of	f Ordnance S	Survey on
		Contains OS	data © Cro	wn Copyright	and databas	se right 2023
			_			_
		Hyl	<b>Net</b>	Nor	th V	Vest
				arhon	Dioxi	ah
		IIY		eline D		ue
		DRAWING TITL				
				N REGUI	LATION	5(2)(j)
		A				T
				RENCE		
/	í 🔨	DRAWING STA	rus			
	 	FINAL FOR		NATION - SUE	BMITTED AT D	EADLINE 7
The local sectors and the sect		drawn RH	снескее РТ		oved a VB	UTHORISED
	 	SCALE @ A1 S		DATE		REVISION
		1:2,5		25/08	/2023	н
Issues						
		E	inu70007	-U.2.4-WI	P-Sheet 1	Э
11 111 11	10 \ \\	<u> </u>				]



	Service Layer Credits: Crown Copyright and c		Bwda/ Buckley	XTI.	:350,000		
		Order Limits					
		Vork No. 44 -	Carbon Dioxi	de Pineline W	/orks		
		Vork No. 44A			onto		
		Construction C		3			
	v	Vork No. 44B	- Temporary	Access			
		Vork No. 44C Construction C		Logistics and			
		Work No. 45 - Northop Hall Above Ground Installation					
		Work No. 45A - Temporary Working Area					
	Work No. 45B - Permanent Access Work No. 46 - Temporary Access						
()					, ,		
		Vork No. 47 -		·			
		Vork No. 57L					
	v v	Vork No. 57M	- Environmei	ntal Mitigation	Area		
	v v	Vork No. 57N	- Environmer	ntal Mitigation	Area		
	н	RH	PT	VB	25/08/2023		
	G F	RH RH	PT PT	VB VB	26/06/2023 15/06/2023		
Cath (UT)	E	NC	PT	VB	18/05/2023		
	D	RH	PT	VB	28/04/2023		
	С	NC	PT	VB	13/01/2023		
Paint (um)	В	NC	PT	VB	13/01/2023		
Path (um)	A	NC	PT	VB	21/09/2022		
	REVISION	DRAWN	CHECKED	APPROVED	DATE		
	SCALE: 1	1:2,500					
	0 5	50 10	0	200			
			0	200 Me	etres		
	Mapping rep	produced by p	permission of	<sup>-</sup> Ordnance S	urvey on		
	behalf of HN	_					
S	Contains OS	S data © Crov	wn Copyright	and databas	se right 2023		
Y Gorlan							
Continued	пуі	Net	NO	TN V	vest		
OPATE OPATE	PROJECT TITL						
		Net C	arbon	Dioxi	de		
Sheet			eline C				
19	DRAWING TITL						
		KS PLAN					
	A	PPLICAT REFE	RENCE		1		
			HEET 2				
	DRAWING STA						
Play Area	drawn RH	CHECKED		oved a VB	UTHORISED AV		
Work No. 57L	SCALE @ A1 S		DATE	I	REVISION		
	1:2,5		25/08	/2023	Н		
FB Path (um)							
	E E	EN070007	-D.2.4-WI	-Sheet 2	U		
	<u></u>						



	statyn A55 Caerwys Service Layer Credits: Crown Copyright and	Treffy mon /Holywell	Carbon Dioxi - Temporary A	de Pipeline W Access	+ smere M53 A56 hester :350,000
Pond	Н	RH	PT	VB	25/08/2023
	G	RH	PT	VB	26/06/2023
	F	RH	PT	VB	15/06/2023
	E	NC	PT	VB	18/05/2023
Ponds	D	RH	PT	VB	28/04/2023
	С	NC	PT	VB	13/01/2023
	B	NC	PT	VB	13/01/2023
N. TOP BAR	A REVISION SCALE: '	NC DRAWN 1:2,500	PT CHECKED	VB APPROVED	21/09/2022 DATE
Pond		50 10	0	200 Me	etres
	behalf of HN	broduced by p ASO S data © Crov			
	Hyl	Net	Nor	th V	Vest
		/Net C Pipe	arbon eline D		de
Po		KS PLAN PPLICAT REFE		CUMEN D.2.4	
	DRAWING STA	TUS DCO EXAMII			
			APPR		UTHORISED
ed on Sheet 20	scale @ a1 s 1:2,	500	date 25/08	/2023	REVISION H
	DRAWING NUI	<sup>iber</sup> EN070007	-D.2.4-WI	P-Sheet 2	1
	J				



WORKS PLAN REGULATION 5(2)(j) APPLICATION DOCUMENT REFERENCE D.2.4 SHEET 22						
DRAWING STATUS FINAL FOR DC	DRAWING STATUS FINAL FOR DCO EXAMINATION - SUBMITTED AT DEADLINE 7					
DRAWN	CHECKE	)	APPROVED	AL	ITHORISED	
RH	P	Γ	VB		AV	
 SCALE @ A1 SIZE		DATE			REVISION	
1:2,500 25/08/2023 H					Н	
DRAWING NUMBER						
ENC	)70007	-D.2.4	4-WP-Sheet	22	2	

### PROJECT TITLE HyNet Carbon Dioxide Pipeline DCO DRAWING TITLE

## **HyNet North West**

Contains OS data © Crown Copyright and database right 2023

Mapping reproduced by permission of Ordnance Survey on behalf of HMSO

SCALE: 1:2,500 0 50 100 200 Metres							
REVISION	DRAWN	CHECKED	APPROVED	DATE			
A	NC	PT	VB	21/09/2022			
В	NC	PT	VB	13/01/2023			
С	NC	PT	VB	13/01/2023			
D	RH	PT	VB	28/04/2023			
E	NC	PT	VB	18/05/2023			
F	RH	PT	VB	15/06/2023			

PT

PT

RH

RH

н


G

25/08/2023

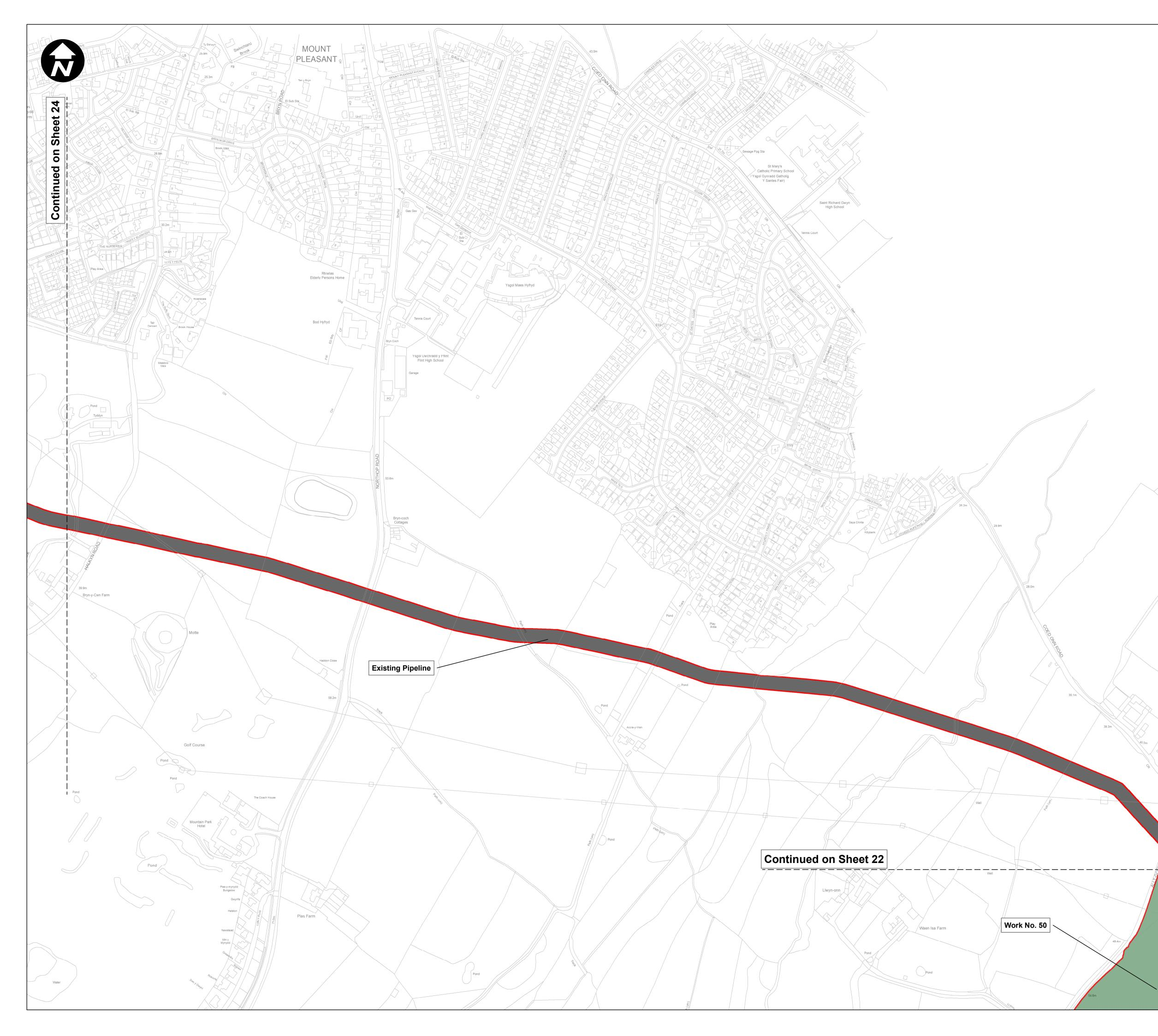
26/06/2023

VB

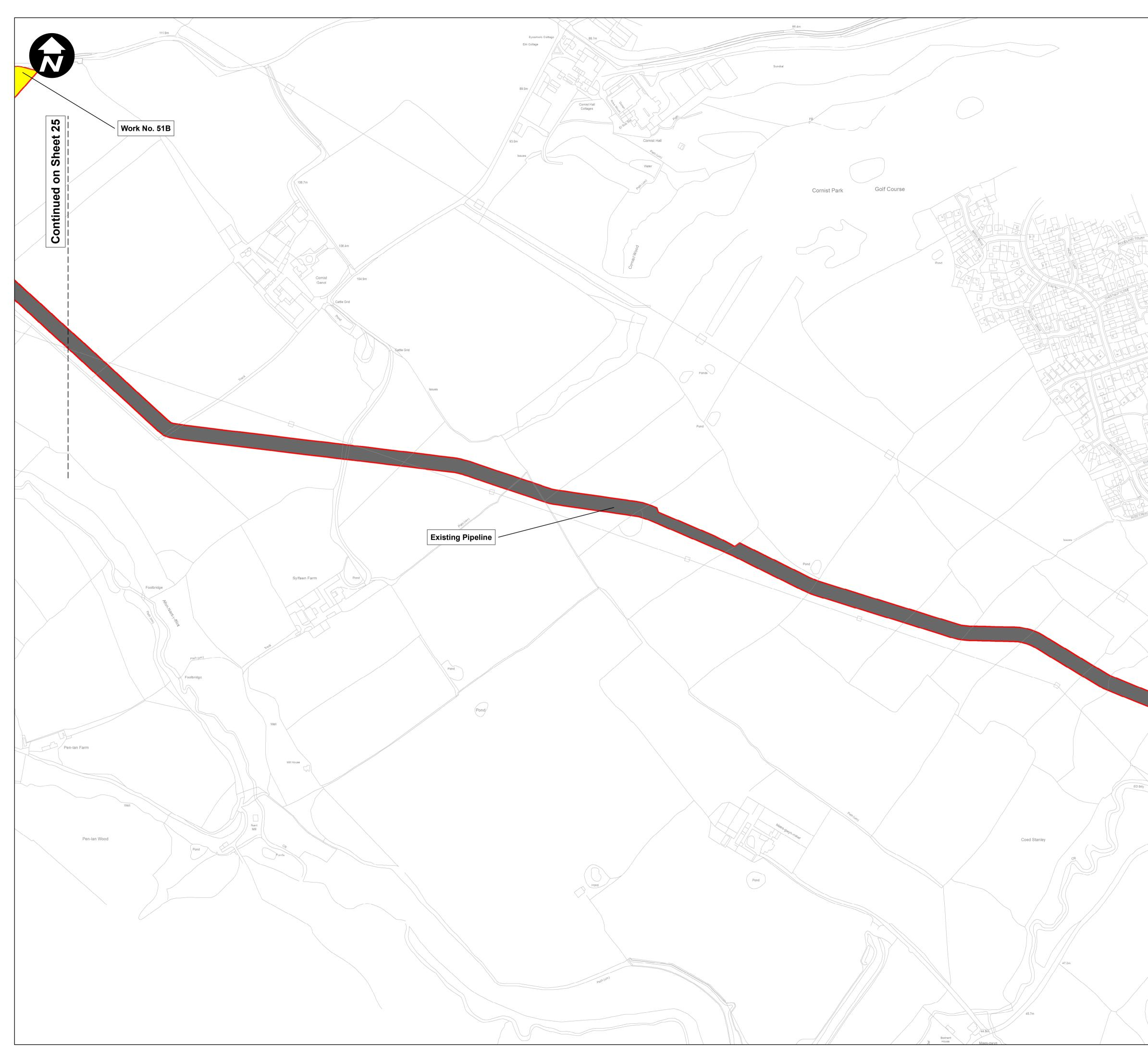
VB



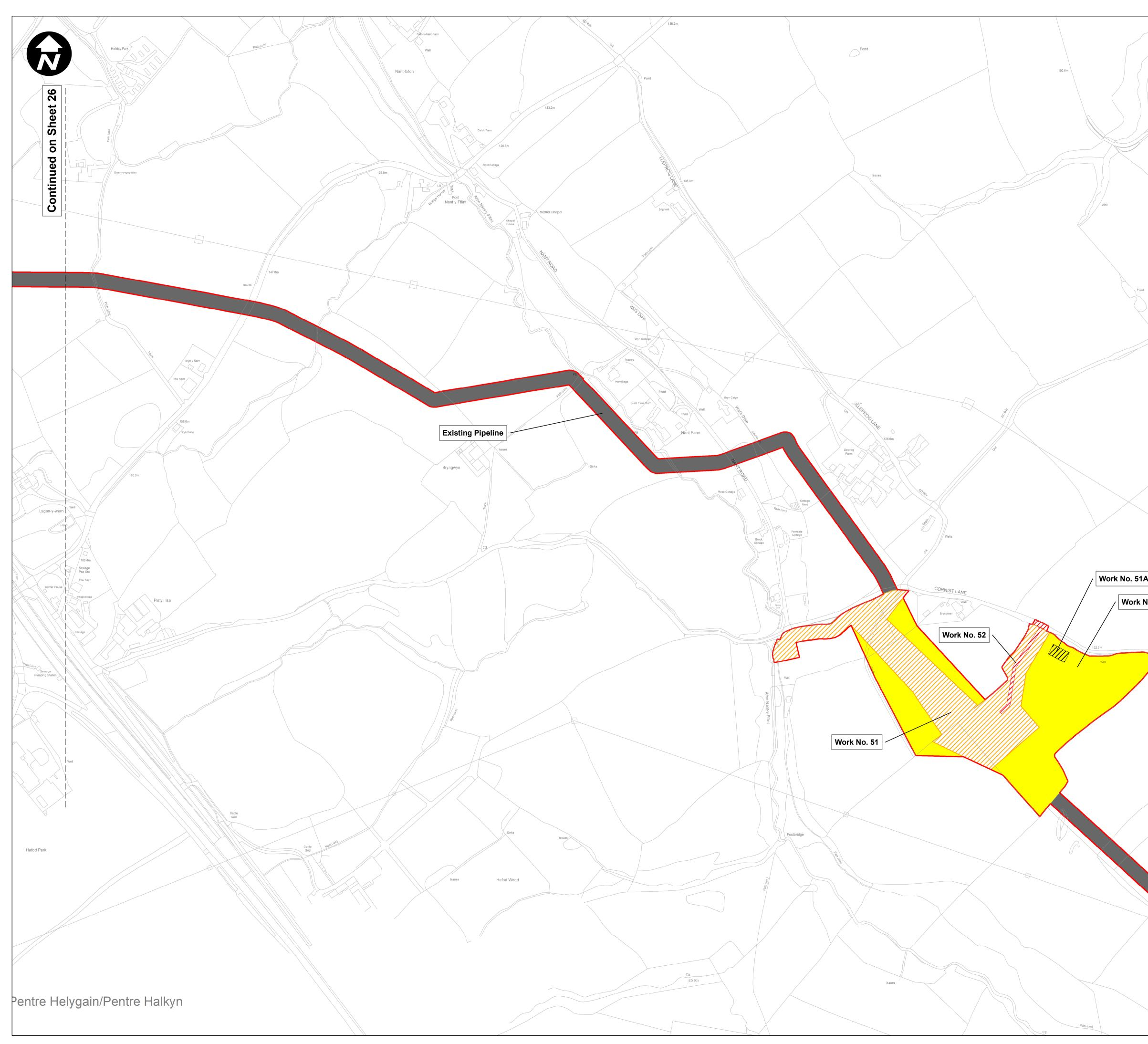
dits: Contains OS data © ind database right 2020
Order Limits
Work No. 47 - Carbon Dioxide Pipeline Works
Work No. 47B - Temporary Access
Work No. 48 - Flint Above Ground Installation
Work No. 48A - Temporary Logistics and Construction Compound
Work No. 49 - Permanent Access
Work No. 50 - Carbon Dioxide Pipeline Works



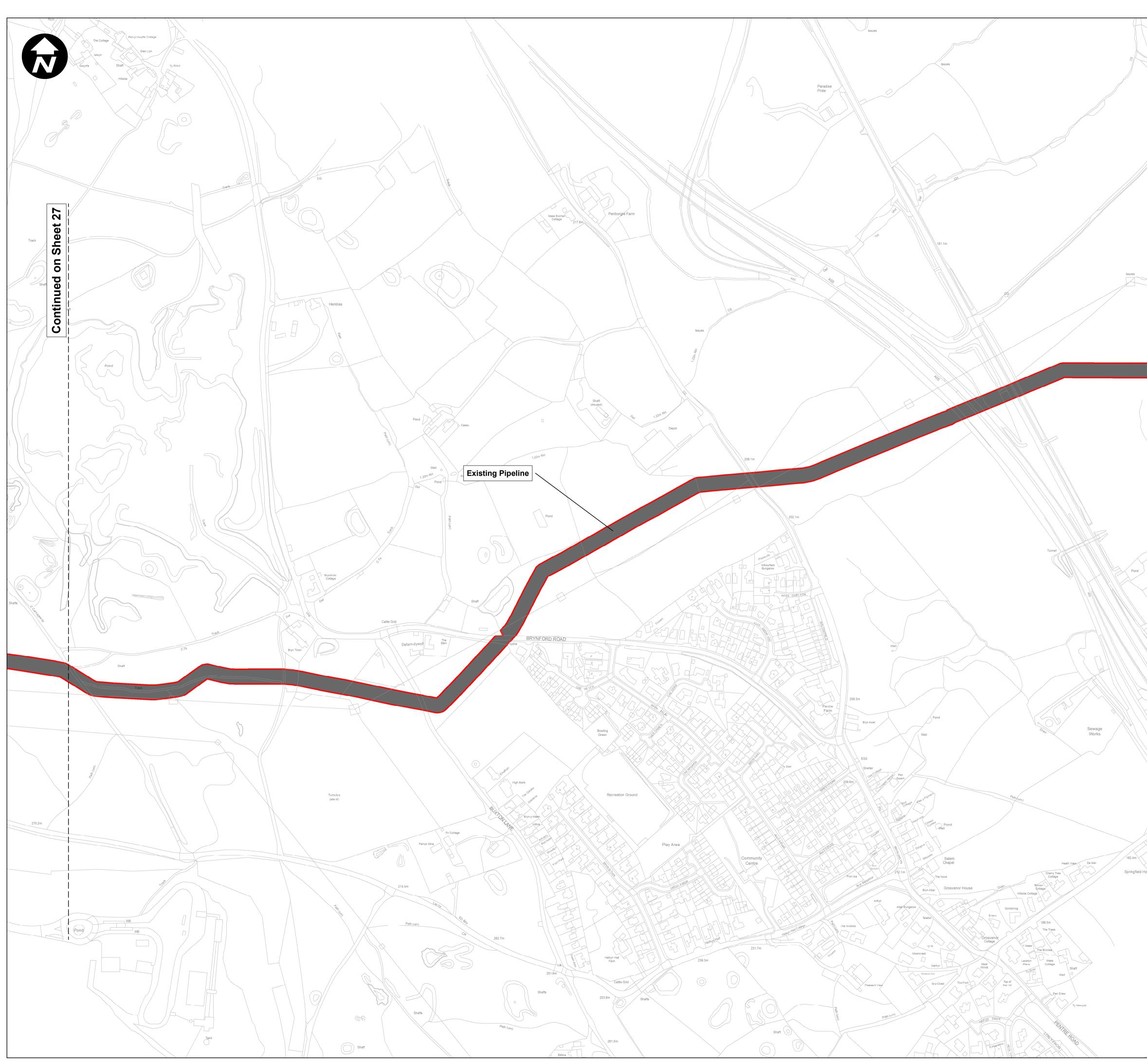
		West Kirb	And I HI	ASI	52 A5300
		ild Road		A41 A561	St
	statyn	A.S. CO	Heswall	Bebington	+
		La trice	M.	53	grand
	A55	Treffynnon / Holywêll	Neston	A550 Elle Port	smere
	Caerwys	Al IC	Y Eflint	XIL	
			- Elint	A5117 A41	M53
			Cei Connah'S Connah'S	Quay A5116	WALL.
		THE !!	A494		A56 hester
		/wydian ange Contains OS data ©	Bwde/ Buckley	A55	050000
	Crown Copyright and d			N MA	:350,000
		order Limits			
	V V	Vork No. 50 -	Carbon Dioxi	de Pipeline W	/orks
	E	xisting Pipeli	ne		
/					
	Н	RH	PT	VB	25/08/2023
	G	RH	PT	VB	26/06/2023
//					
	F	RH	PT	VB	15/06/2023
	F	RH	PT	VB	15/06/2023
$\square$	F	RH NC	PT PT	VB VB	15/06/2023 18/05/2023
$\square$					
	E	NC	PT	VB	18/05/2023
	E D C	NC RH NC	PT PT PT	VB VB VB	18/05/2023 28/04/2023 13/01/2023
	E D C B	NC RH NC NC	PT PT PT PT	VB VB VB VB	18/05/2023 28/04/2023 13/01/2023 13/01/2023
	E D C	NC RH NC	PT PT PT	VB VB VB	18/05/2023 28/04/2023 13/01/2023
	E D C B	NC RH NC NC	PT PT PT PT	VB VB VB VB	18/05/2023 28/04/2023 13/01/2023 13/01/2023
	E D C B A	NC RH NC NC NC DRAWN	PT PT PT PT PT	VB VB VB VB VB	18/05/2023 28/04/2023 13/01/2023 13/01/2023 21/09/2022
	E D C B A <b>REVISION</b>	NC RH NC NC NC DRAWN	PT PT PT PT PT	VB VB VB VB VB	18/05/2023 28/04/2023 13/01/2023 13/01/2023 21/09/2022
	E D C B A REVISION SCALE: 1	NC RH NC NC DRAWN :2,500	PT PT PT PT CHECKED	VB         VB         VB         VB         VB         VB         VB         VB	18/05/2023 28/04/2023 13/01/2023 13/01/2023 21/09/2022
	E D C B A REVISION SCALE: 1	NC RH NC NC NC DRAWN	PT PT PT PT CHECKED	VB VB VB VB APPROVED	18/05/2023 28/04/2023 13/01/2023 13/01/2023 21/09/2022 DATE
	E D C B A REVISION SCALE: 1	NC RH NC NC DRAWN :2,500	PT PT PT PT CHECKED	VB VB VB VB APPROVED	18/05/2023 28/04/2023 13/01/2023 13/01/2023 21/09/2022
	E D C B A REVISION SCALE: 1 O 5 Mapping rep	NC RH NC NC DRAWN :2,500	PT PT PT PT CHECKED	VB VB VB VB APPROVED	18/05/2023 28/04/2023 13/01/2023 13/01/2023 21/09/2022 DATE
	E D C B A REVISION SCALE: 1 O SCALE: 1 Mapping rep behalf of HM	NC RH NC NC DRAWN :2,500	PT PT PT PT CHECKED	VB VB VB VB APPROVED	18/05/2023 28/04/2023 13/01/2023 13/01/2023 21/09/2022 DATE
	E D C B A REVISION SCALE: 1 O SCALE: 1 Mapping rep behalf of HM	NC RH NC NC DRAWN :2,500	РТ РТ РТ РТ <b>СНЕСКЕД</b>	VB VB VB VB APPROVED	18/05/2023 28/04/2023 13/01/2023 13/01/2023 21/09/2022 DATE
nn Farm	E D C B A REVISION SCALE: 1 O SCALE: 1 Mapping rep behalf of HM	NC RH NC NC DRAWN :2,500	PT PT PT PT CHECKED	VB VB VB VB APPROVED	18/05/2023 28/04/2023 13/01/2023 13/01/2023 21/09/2022 DATE
nn Farm	E D C B A REVISION SCALE: 1 O 5 Mapping rep behalf of HM Contains OS	NC RH NC NC DRAWN :2,500 50 10 roduced by p SO 50 ata © Crov	PT PT PT PT CHECKED	VB VB VB VB APPROVED	18/05/2023 28/04/2023 13/01/2023 21/09/2022 DATE etres urvey on se right 2023
nn Farm	E D C B A REVISION SCALE: 1 O 5 Mapping rep behalf of HM Contains OS	NC RH NC NC DRAWN :2,500 50 10 roduced by p SO 50 ata © Crov	PT PT PT PT CHECKED	VB VB VB VB APPROVED	18/05/2023 28/04/2023 13/01/2023 13/01/2023 21/09/2022 DATE
nn Farm	E D C B A REVISION SCALE: 1 O 5 Mapping rep behalf of HM Contains OS	NC RH NC NC DRAWN :2,500 50 10 roduced by p SO 50 ata © Crov	PT PT PT PT CHECKED	VB VB VB VB APPROVED	18/05/2023 28/04/2023 13/01/2023 21/09/2022 DATE etres urvey on se right 2023
nn Farm	E D C B A REVISION SCALE: 1 O C Mapping rep behalf of HM Contains OS Hyvr	NC RH NC NC NC DRAWN :2,500 50 10 Froduced by p SO 6 data © Crow	PT PT PT PT CHECKED	VB VB VB VB APPROVED	18/05/2023         28/04/2023         13/01/2023         13/01/2023         21/09/2022         DATE
nn Farm	E D C B A REVISION SCALE: 1 O C Mapping rep behalf of HM Contains OS Hyvr	NC RH NC NC NC DRAWN :2,500 50 10 Froduced by p SO 6 data © Crow	PT PT PT PT CHECKED	VB VB VB VB APPROVED	18/05/2023         28/04/2023         13/01/2023         13/01/2023         21/09/2022         DATE
nn Farm	E D C B A REVISION SCALE: 1 O C Mapping rep behalf of HM Contains OS Hyvr	NC RH NC NC NC <b>DRAWN</b> :2,500 50 10 Foduced by P SO 6 data © Crov	PT PT PT PT CHECKED	VB VB VB VB APPROVED	18/05/2023         28/04/2023         13/01/2023         13/01/2023         21/09/2022         DATE
nn Farm	E D C B A REVISION SCALE: 1 O C Mapping rep behalf of HM Contains OS Hyvr	NC RH NC NC NC <b>DRAWN</b> :2,500 50 10 Foduced by P SO 6 data © Crov	PT PT PT PT CHECKED	VB VB VB VB APPROVED	18/05/2023         28/04/2023         13/01/2023         13/01/2023         21/09/2022         DATE
nn Farm	E D C B A REVISION SCALE: 1 O C Mapping rep behalf of HM Contains OS Hyvr PROJECT TITLE Hy	NC RH NC NC NC DRAWN :2,500 50 10 FOUCED by P SO 6 data © Crow	PT PT PT PT CHECKED	VB VB VB VB APPROVED	18/05/2023         28/04/2023         13/01/2023         13/01/2023         21/09/2022         DATE
nn Farm	E D C B A REVISION SCALE: 1 O C Mapping rep behalf of HM Contains OS Hyv PROJECT TITLE Hy DRAWING TITLE WORH	NC RH NC NC NC <b>DRAWN</b> :2,500 50 10 FOUCED by F SO 6 data © Crow	PT PT PT PT CHECKED	VB VB VB VB APPROVED	18/05/2023         28/04/2023         13/01/2023         13/01/2023         21/09/2022         DATE
nn Farm	E D C B A REVISION SCALE: 1 O C Mapping rep behalf of HM Contains OS Hyv PROJECT TITLE Hy DRAWING TITLE WORH	NC RH NC NC NC DRAWN :2,500 50 10 F roduced by p SO data © Crow So data © Crow	PT PT PT PT CHECKED	VB VB VB VB APPROVED	18/05/2023         28/04/2023         13/01/2023         13/01/2023         21/09/2022         DATE
nn Farm	E D C B A REVISION SCALE: 1 O C Mapping rep behalf of HM Contains OS Hyv PROJECT TITLE Hy DRAWING TITLE WORH	NC RH NC NC NC DRAWN :2,500 50 10 F roduced by p SO data © Crow So data © Crow So So data © Crow	PT PT PT PT CHECKED	VB VB VB VB APPROVED	18/05/2023         28/04/2023         13/01/2023         13/01/2023         21/09/2022         DATE
nn Farm	E D C B A REVISION SCALE: 1 O C Mapping rep behalf of HM Contains OS Hyv PROJECT TITLE Hy DRAWING TITLE WORH	NC RH NC NC NC DRAWN :2,500 50 10 F roduced by p SO data © Crow So data © Crow So So data © Crow	PT PT PT PT CHECKED	VB VB VB VB APPROVED	18/05/2023         28/04/2023         13/01/2023         13/01/2023         21/09/2022         DATE
nn Farm	E D C B A REVISION SCALE: 1 O C Mapping rep behalf of HM Contains OS Hyvr PROJECT TITLE Hy DRAWING TITLE WORE A	NC RH NC NC NC C RAWN :2,500 50 10 FOUCED by F SO 6 data © Crow SO 6 data © Crow SO 6 data © Crow SO 6 data © Crow	PT PT PT PT CHECKED	VB VB VB VB APPROVED CO CO Me Tordnance S and databas Th V Dioxie CO CO	18/05/2023         28/04/2023         13/01/2023         13/01/2023         21/09/2022         DATE
nn Farm	E D C B A REVISION SCALE: 1 O C Mapping rep behalf of HM Contains OS Hyvr PROJECT TITLE Hy DRAWING TITLE WORE A	NC RH NC NC NC C RAWN :2,500 50 10 FOUCED by F SO 6 data © Crow SO 6 data © Crow SO 6 data © Crow SO 6 data © Crow	PT PT PT PT CHECKED	VB VB VB VB APPROVED CO CO Me Tordnance S and databas Th V Dioxie CO CO	18/05/2023         28/04/2023         13/01/2023         13/01/2023         21/09/2022         DATE
nn Farm	E D C B A REVISION SCALE: 1 O C Mapping rep behalf of HM Contains OS Hyvr PROJECT TITLE Hy DRAWING TITLE WORE A	NC RH NC NC NC C RAWN :2,500 50 10 FOUCED by F SO 6 data © Crow SO 6 data © Crow SO 6 data © Crow SO 6 data © Crow	PT PT PT PT CHECKED O O O O O O O O O O O O O O O O O O O	VB VB VB VB APPROVED CO CO Me CORDANCE S and databas Th V Dioxie CO CO	18/05/2023         28/04/2023         13/01/2023         13/01/2023         21/09/2022         DATE         etres         ourvey on         se right 2023         Vest         off         5(2)(j)         T         oeADLINE 7         oeADLINE 7
nn Farm	E D C B A REVISION SCALE: 1 O C Mapping rep behalf of HM Contains OS Hyvr PROJECT TITLE Hy DRAWING TITLE WORE A	NC RH NC NC NC <b>DRAWN</b> :2,500 50 10 50 10 50 10 50 10 50 10 50 10 50 10 50 50 50 10 50 50 50 10 5	PT PT PT PT CHECKED	VB VB VB VB APPROVED CO CO Me CORDANCE S and databas Th V Dioxie CO CO	18/05/2023         28/04/2023         13/01/2023         13/01/2023         21/09/2022         DATE         etres         ourvey on         se right 2023         Vest         for a state of the s
nn Farm	E D C B A REVISION SCALE: 1 O C Mapping rep behalf of HM Contains OS Mapping rep behalf of HM Contains OS DRAWING TITLE WORL A DRAWING TITLE WORL A DRAWING STAT FINAL FOR DRAWN	NC RH NC NC NC DRAWN :2,500 50 10 50 50 50 10 5	PT PT PT PT CHECKED	VB VB VB VB APPROVED	18/05/2023         28/04/2023         13/01/2023         13/01/2023         21/09/2022         DATE         etres         ourvey on         se right 2023         Vest         off         5(2)(j)         T         oeADLINE 7         oeADLINE 7
nn Farm	E D C B A REVISION SCALE: 1 O C Mapping rep behalf of HM Contains OS H V Contains OS PROJECT TITLE H Y DRAWING TITLE H Y C DRAWING TITLE H Y C DRAWING STAT FINAL FOR DRAWN RH	NC RH NC NC NC DRAWN :2,500 50 10 50 50 50 10 50 50 50 50 50 50 50 50 50 50 50 50 50 50 50 50 5	PT PT PT PT CHECKED	VB VB VB VB APPROVED APPROVED CO CO CO CO CO CO CO CO CO CO CO CO CO	18/05/2023         28/04/2023         13/01/2023         13/01/2023         21/09/2022         DATE         etres         ourvey on         se right 2023         Vest         for a state of the s
nn Farm	E D C B A REVISION SCALE: 1 O SCALE: 1 O SCALE: 1 C D C D C D C D C C C C C C C C C C C	NC RH NC NC NC DRAWN :2,500 50 10 50 50 50 10 50 50 50 10 50 50 50 50 50 50 50 50 50 50 50 50 50 50 50 50 5	PT PT PT PT CHECKED	VB VB VB VB APPROVED APPROVED CO CO CO CO CO CO CO CO CO CO CO CO CO	18/05/2023         28/04/2023         13/01/2023         13/01/2023         21/09/2022         DATE         etres         ourvey on         se right 2023         Vest         for a set of the s
nn Farm	E D C B A REVISION SCALE: 1 O SCALE: 1 O SCALE: 1 Mapping rep behalf of HM Contains OS Mapping rep behalf of HM Contains OS DRAWING TITL WORL A DRAWING TITL WORL A DRAWING STAT FINAL FOR A DRAWING STAT FINAL FOR A DRAWING STAT FINAL FOR A DRAWING STAT	NC RH NC NC NC DRAWN :2,500 50 10 F CO 10 F CO 10 F CO 10 F CO CO CO CO CO CO CO CO CO CO CO CO CO	PT PT PT PT CHECKED	VB VB VB VB APPROVED CO CO CO CO CO CO CO CO CO CO CO CO CO	18/05/2023         28/04/2023         13/01/2023         13/01/2023         21/09/2022         DATE         etres         ourvey on         se right 2023         Vest         for a set of the s



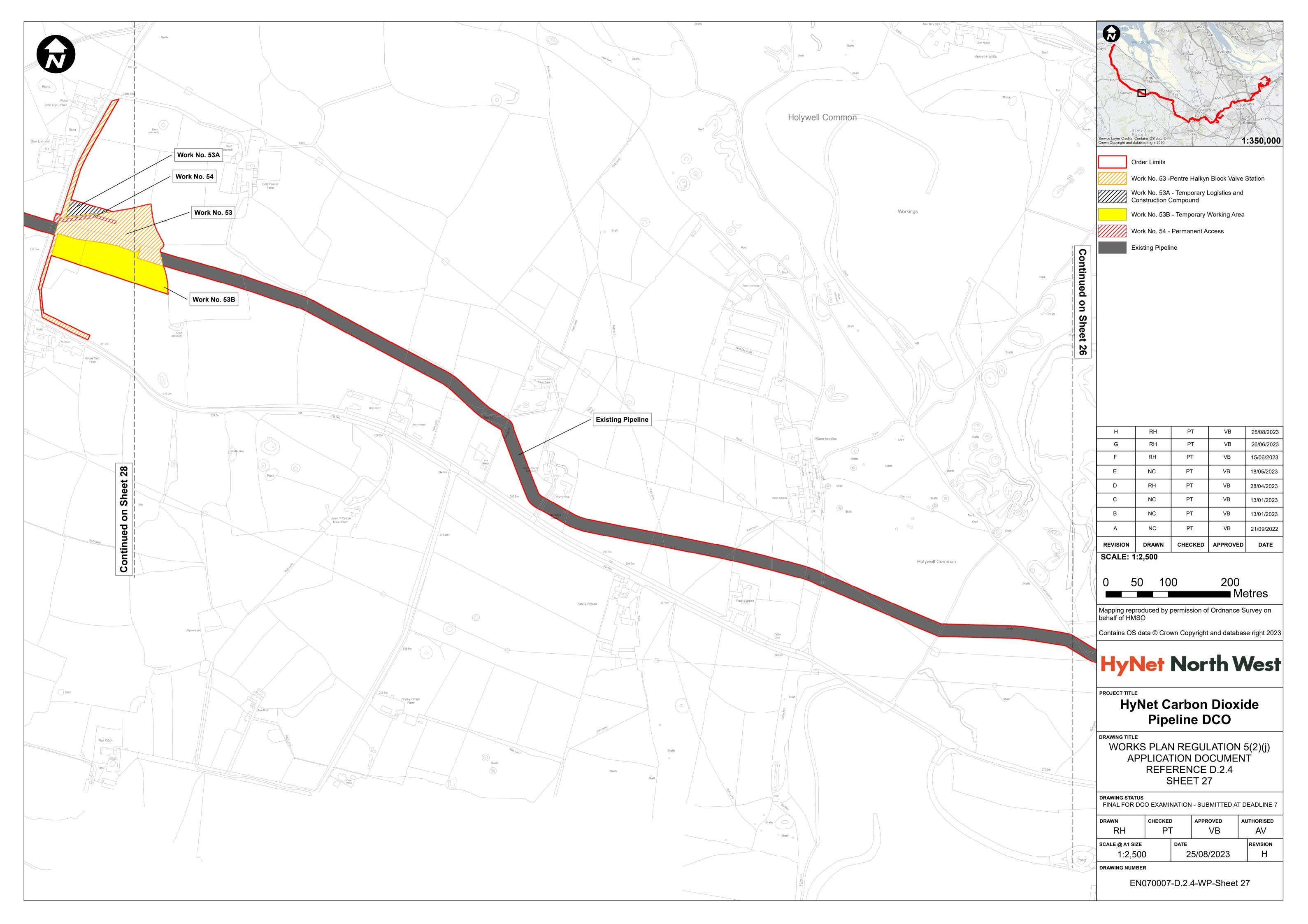
		<b>R</b> che	nnel Wild Road	the second second second	A41 A581	A5300
		statyn		Heswall	Bebington	+
		A55	Treffy mon // Holywell	Neston	A550 Elles Port	smere M
		Caerw	ys E	Y Fflint	A5117 A41	
			A.M.	Cei Conn Cońnah'S ( Shotto	an / A5116 JQuay A5116	M53 A56 A51
		ih Color	Clwydian Rango	Bwde Buckley	XII	hester
			its: Contains OS data © nd database right 2020		ASS	:350,000
			Order Limits			
			Work No. 51B	- Temporary	Working Area	
	WOODLAND DRIVE	g	Existing Pipeli	ne		
		Califier				
Plas Newydd	<b>C</b> O					
Farm						
	ntinued					
OREENDANK DRIVE	d on					
	Sheet	AL CO				
T T T T T T T T T T T T T T T T T T T	123	10-1				
10						
DOVERCH	035 C					
WW CRESCENT	Play Area					
		al H	RH	PT	VB	25/08/2023
cent cent		G	RH	PT	VB	26/06/2023
		F	RH	PT	VB	15/06/2023
		E	NC	PT	VB	18/05/2023
		D C	RH NC	PT PT	VB VB	28/04/2023 13/01/2023
		В	NC	PT	VB	13/01/2023
	Pond Tyddyn	Α	NC	PT	VB	21/09/2022
		REVISION	DRAWN	CHECKED	APPROVED	DATE
	-41	SCALE:	1:2,500	<u> </u>		
		0	50 10	0	200	
		0	50 10	0	200 Me	etres
			eproduced by	permission of	f Ordnance S	urvey on
		behalf of H		<b>o</b>		
		Contains C	DS data © Crov	wn Copyrignt	and databas	e right 2023
Swinchiard Brook		Hy	Net	Nor	+h \A	loct
Swinch		ТУ				<b>VC</b> 21
- X Ó	39.9m Bryn-y-Cwn Fa	PROJECT TI	TLE			
		H	yNet C			de
			Pipe	eline D	000	
	$\mathcal{A}$	DRAWING TI				
			RKS PLAN APPLICA		CUMEN	T
			APPLICA <sup>-</sup> REFE	FION DO	D.2.4	Т
			APPLICA REFE S	FION DO	D.2.4	T
		DRAWING ST	APPLICA REFE S	FION DO RENCE HEET 24	D.2.4 4	
		DRAWING ST FINAL FO DRAWN	APPLICA REFE S ratus r dco examin checker	FION DO RENCE SHEET 24 NATION - SUE	D.2.4 4 BMITTED AT D OVED AI	PEADLINE 7
		DRAWING ST FINAL FO DRAWN RH	APPLICA REFE S ratus rr DCO EXAMII CHECKEL P1	FION DO RENCE HEET 24 NATION - SUE	D.2.4 4 BMITTED AT D	DEADLINE 7 UTHORISED AV
		DRAWING ST FINAL FO DRAWN RH SCALE @ A1	APPLICA REFE S ratus rr DCO EXAMII CHECKEL P1	TION DO RENCE HEET 24 NATION - SUE APPR DATE	D.2.4 4 BMITTED AT D OVED AI	PEADLINE 7
	Pond	DRAWING ST FINAL FO DRAWN RH SCALE @ A1	APPLICA REFE S ratus rd DCO EXAMII CHECKEE PT size ,500	TION DO RENCE HEET 24 NATION - SUE APPR DATE	D.2.4 4 BMITTED AT D OVED AU VB	PEADLINE 7 UTHORISED AV REVISION
		DRAWING ST FINAL FO DRAWN RH SCALE @ A1 1:2 DRAWING NU	APPLICA REFE S ratus rd DCO EXAMII CHECKEE PT size ,500	TION DO RENCE SHEET 24 NATION - SUE DATE 25/08	D.2.4 4 BMITTED AT D OVED AN VB	DEADLINE 7 UTHORISED AV REVISION H

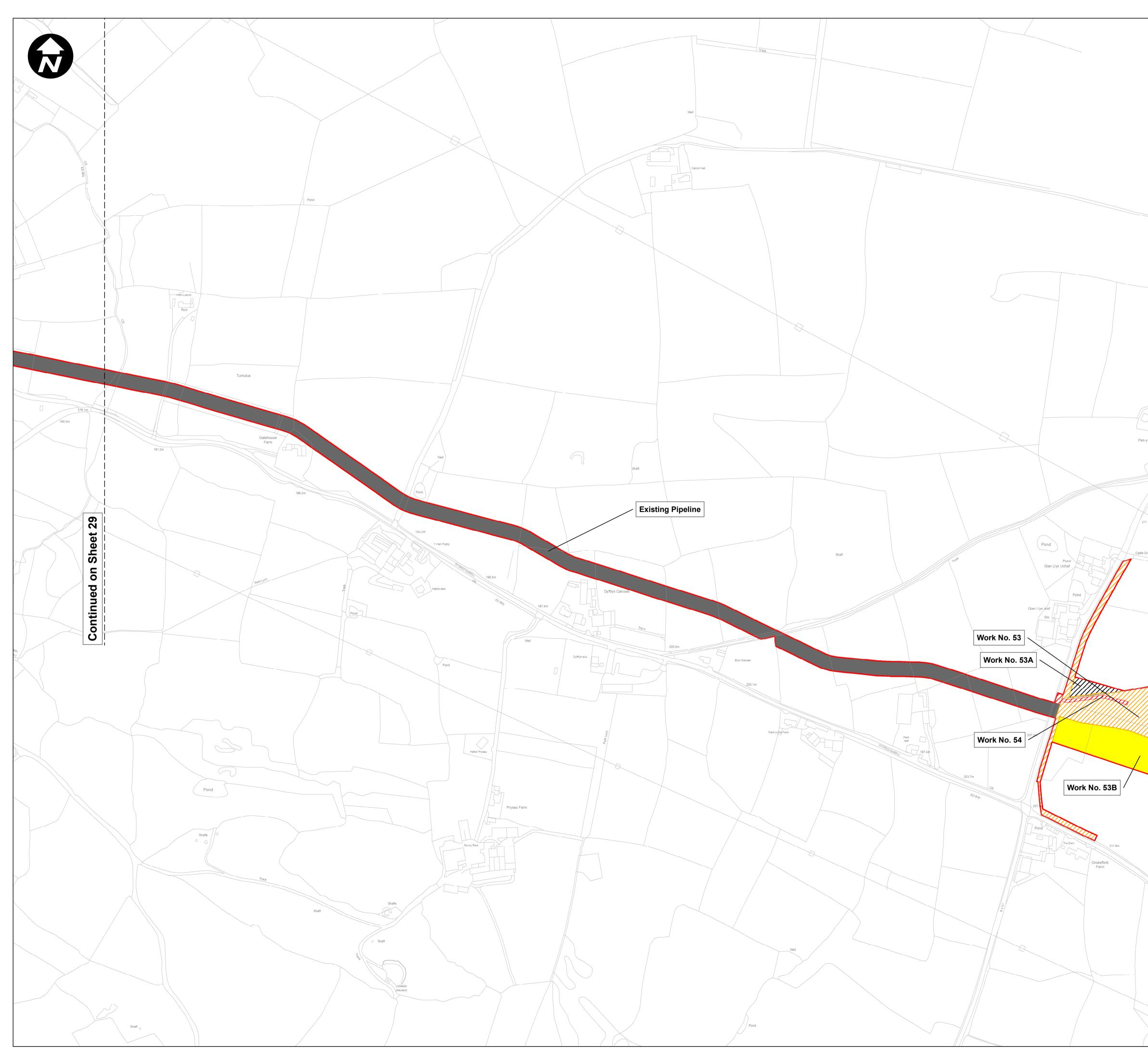


			statyn	Contration of the	Heswall	Bebington	+
$\langle \langle \rangle$				Treffymon	Neston	A550 Elles	smere M
			A55 Caerwys	//Holywell	Filint	Port	C. C.
			Caerwys		Flint Cei Conna	A5117 A41	M53
				- 1	Connah'S Shotto A 494	QuayA5116	A56 A51
	-		1961	C/wydian Range	Bwde	211	Mr. F.
		$\backslash$	Service Layer Credits Crown Copyright and	:: Contains OS data © database right 2020	A STA	A55	:350,000
				Order Limits			
				Work No. 51 -	Cornist Lane	Block Valve S	Station
				Work No. 51A	- Temporary l		
				Construction C		A	
				Work No. 51B		-	
				Work No. 52 -	Permanent A	ccess	
				Existing Pipelii	ne		
Pond							
2	/						
	/						
×							
					PT	VB	25/00/2025
_			H G	RH RH	РТ РТ	VB VB	25/08/2023 26/06/2023
			F	RH	PT	VB	15/06/2023
			E	NC	PT	VB	18/05/2023
· · · · · · · · · · · · · · · · · · ·			D	RH	PT	VB	28/04/2023
]			С	NC	PT	VB	13/01/2023
51A			В	NC	PT	VB	13/01/2023
'k No. 51B			A	NC	PT	VB	21/09/2022
			REVISION	DRAWN	CHECKED	APPROVED	DATE
			SCALE:	1:2,500			
					_		
			0 :	50 10	0	200	straa
							etres
I	C		Mapping re behalf of HI	produced by p MSO	permission of	Ordnance S	urvey on
	Continued		Contains O	S data © Crov	wn Copyright	and databas	e right 2023
	linu				17 0.0		
	Jed		Hv	Net	Nor	th W	lact
	on		• • <b>y</b>				631
	1	r	PROJECT TIT	LE			
	Sheet			Vet C	arbon	Dioxi	de
	24				eline D		
	L		DRAWING TIT			-	
			WOR	KS PLAN			
			A				Т
					RENCE		
			FINAL FOF	ATUS R DCO EXAMIN	NATION - SUE	MITTED AT D	EADLINE 7
			DRAWN	CHECKED	APPR	OVED AU	JTHORISED
			RH	PT		VB	AV
			SCALE @ A1 3 1 · 2	size 500	date 25/08	/2023	revision H
			I.∠, DRAWING NU		20/00/		
				EN070007	-D 2 7-//ľ	D_Sheet 2	5
							-

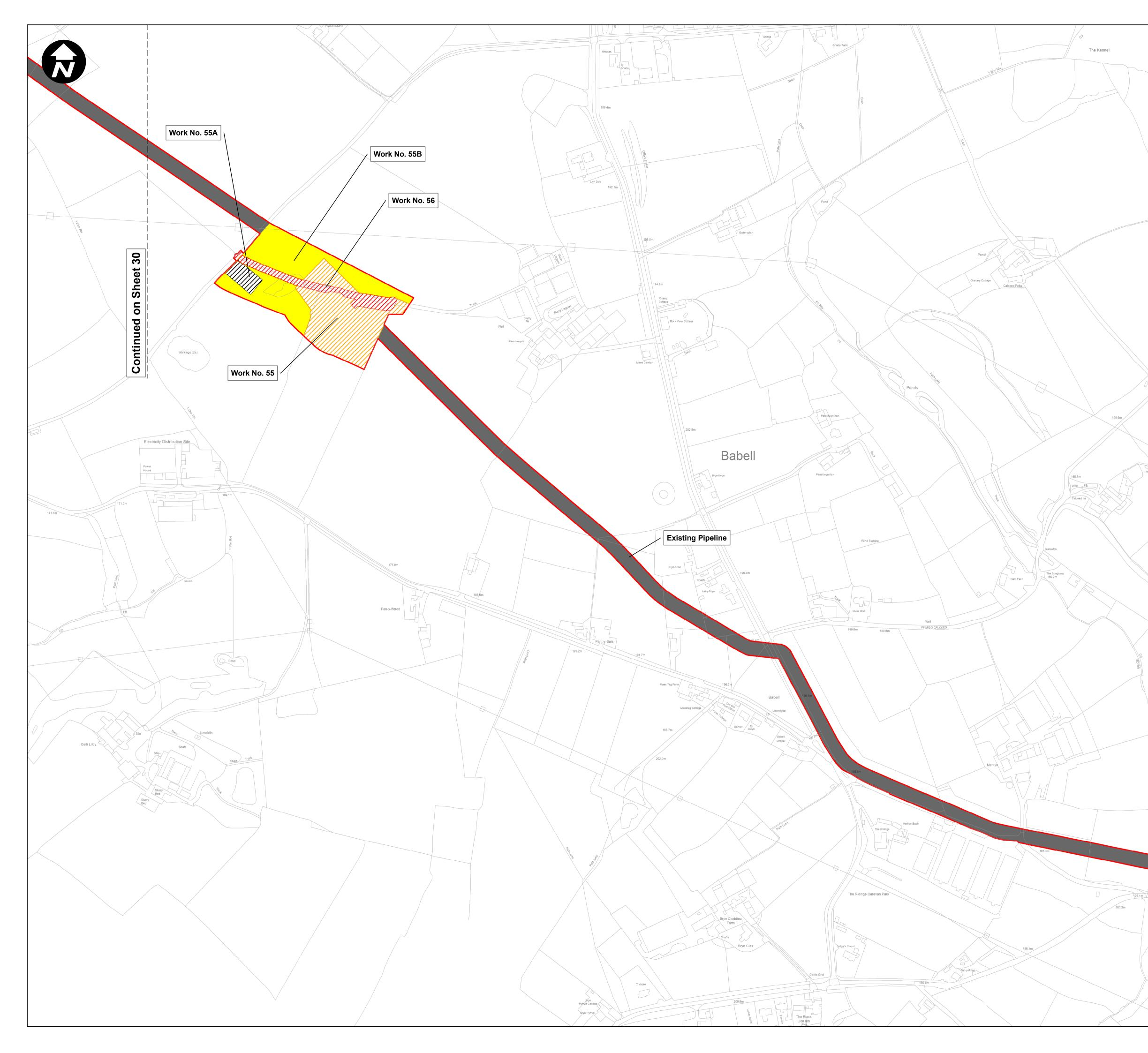


		Channe	) West Kirt	And I HI	A41	62 A5300
	Slasdir View	statyn W	lld Road	Heswall	Bebington	+
	, All		La fair o	M	al land	frond
		A55	Treffy mon / Holywell	Néston	A550 Elle Por	smere M
		Caerwys	E .	Y Fflint	A5117 A41	
		L		Cei Conn. Connah'S	Quay A5116	A56
	Holida		Jwydian	A494 Bwd@/		A51 Chester
			Contains OS data ©	Buckley	A55	:350,000
	0		order Limits			
	ont					
	Continued		xisting Pipeli	ne		
	on (					
	Sheet					
	25					
	Path Lum					
		н	RH	PT	VB	25/08/2023
		G	RH	PT	VB	26/06/2023
		F	RH	PT	VB	15/06/2023
		E	NC	PT	VB	18/05/2023
(FFFS)		D	RH	PT	VB	28/04/2023
		С	NC	PT	VB	13/01/2023
Lygan-y-wen	Well	В	NC	PT	VB	13/01/2023
	oold	A	NC	PT	VB	21/09/2022
			DRAWN	CHECKED	APPROVED	DATE
	166.4m Sewage	SCALE: 1	:2,500			
Corner House	Ppg Sta Erw Bach	0 5	50 10	0	200	
	Şwallowdale					etres
				permission of	<sup>-</sup> Ordnance S	Survey on
/ \	Garage	behalf of HM				
		Contains OS	o data © Cro	wn Copyright	and databas	se right 2023
Path (um) Sewage Pumping Station						
		пуг	vet	INOL	TN V	Vest
HX.			F			
				arbon	Dioxi	de
		•• •		eline D		
~~~~~~~~~~~~~~~~~~~~~~~~~~~~~~~~~~~~~~	Well	DRAWING TITL				
tel				N REGUI	ATION	5(2)(j)
			PPLICA	FION DO	CUMEN	
	1			RENCE		
~					0	
0-6-25-1		DRAWING STAT		NATION - SUE	MITTED AT D	DEADLINE 7
Hafod Park		DRAWN	CHECKE			UTHORISED
		RH	P		VB	AV
		scale@a1 si 1:2,5		date 25/08	/2023	revision H
				20,00		· · ·
				-D.2.4-WI	P-Sheet 2	6
				vvi		-
				-D.2.4-WF	P-Sheet 2	6

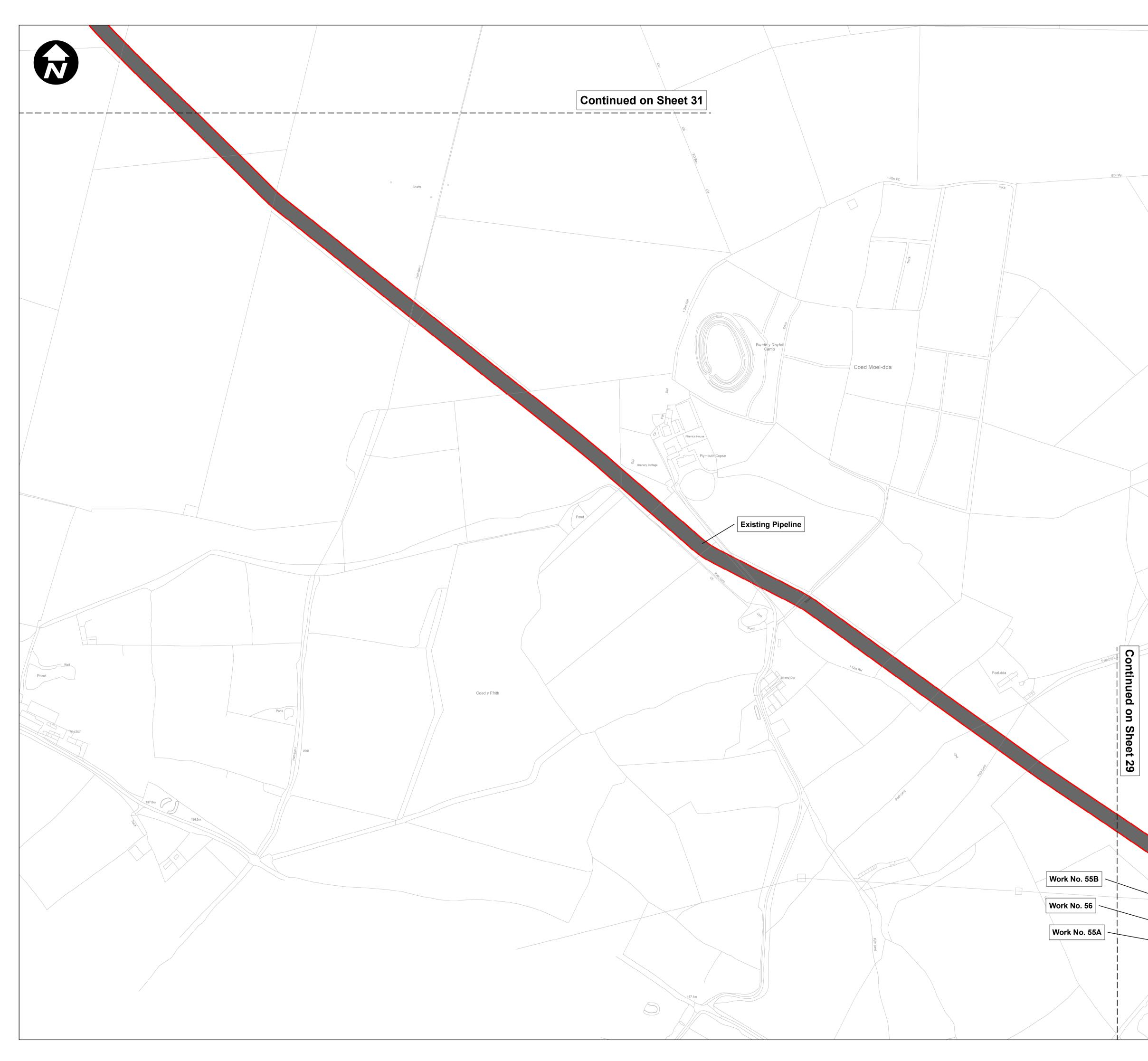




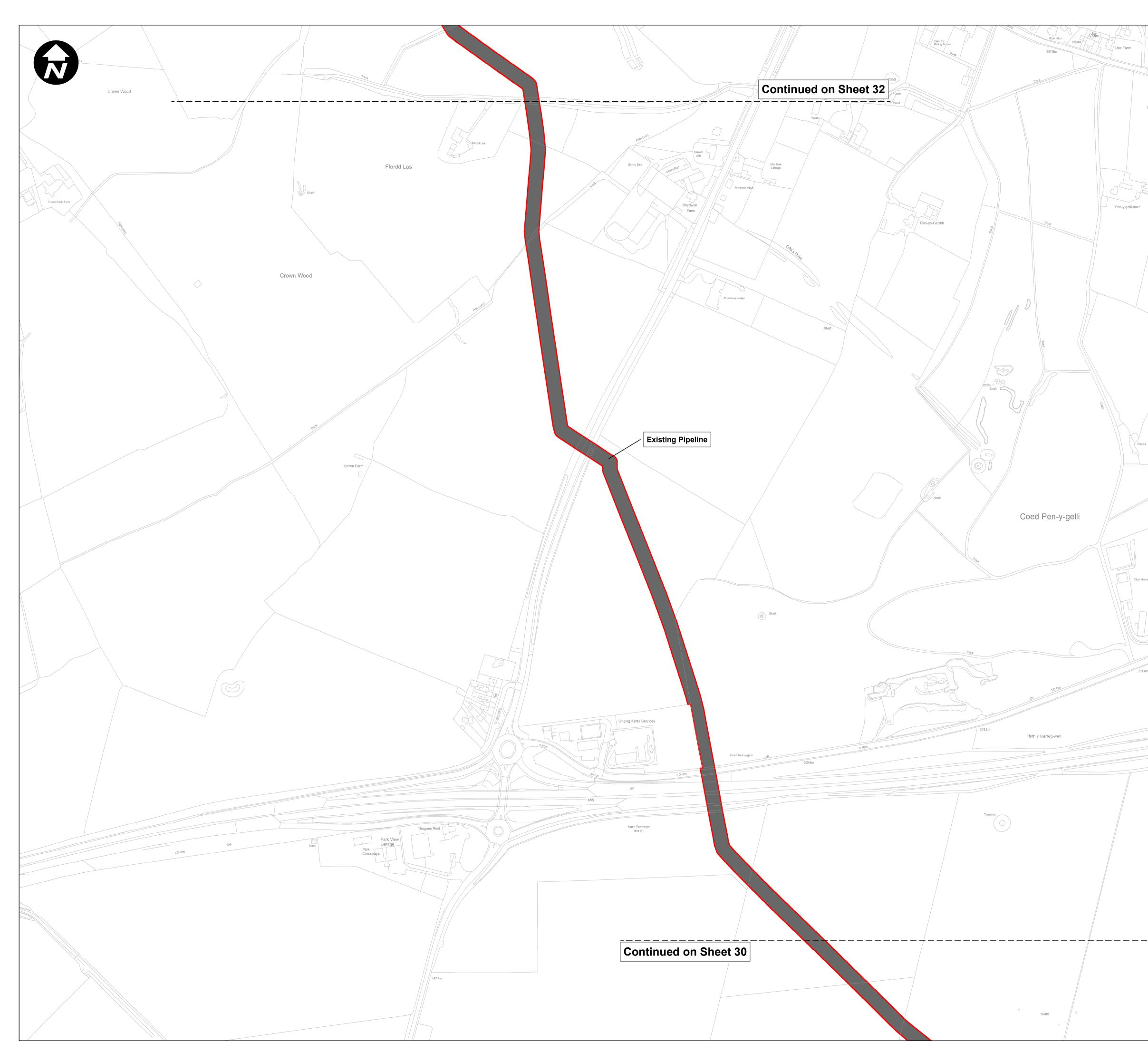
Chwarel Wen Shaft	statyn Service Layer Credits: C Crown Copyright and dd W W W W W W W W W W W W W W W W W W	Trefymon Trefymon Protection Contains OS data © ander Limits Vork No. 53 -I Vork No. 53A construction C	Pentre Halkyr Compound - Temporary N Permanent A	A 550 A 5117 A 41 A 5117 A 41 A 5110 A 5110	t t t t t t t t t t t t t t
Shafts Shafts Continued on Sheet 27 Shafts Shafts	H G F E D C B	RH RH RH NC RH NC NC	РТ РТ РТ РТ РТ РТ РТ	VB VB VB VB VB VB VB VB	25/08/2023 26/06/2023 15/06/2023 18/05/2023 28/04/2023 13/01/2023 13/01/2023
(disused)	В	NC	PT	VB	21/09/2022
Shaft (disused)	REVISION	DRAWN	CHECKED		21/09/2022 DATE
Shaft	SCALE: 1	:2,500 0 10 roduced by p	0 permission of	200 Me f Ordnance S	etres
Shaft (disused)		Net C Pipe		th V Dioxi	Vest
215.0m 218.7m	WORI AI drawing stat	KS PLAN PPLICA REFE S	N REGUI FION DO RENCE HEET 20 NATION - SUE	CUMEN D.2.4 8	T
	drawn RH	СНЕСКЕГ		oved a VB	UTHORISED AV
	scale @ a1 si 1:2,5 drawing num	500	date 25/08	/2023	REVISION H
Well	E	N070007	-D.2.4-WI	P-Sheet 2	8



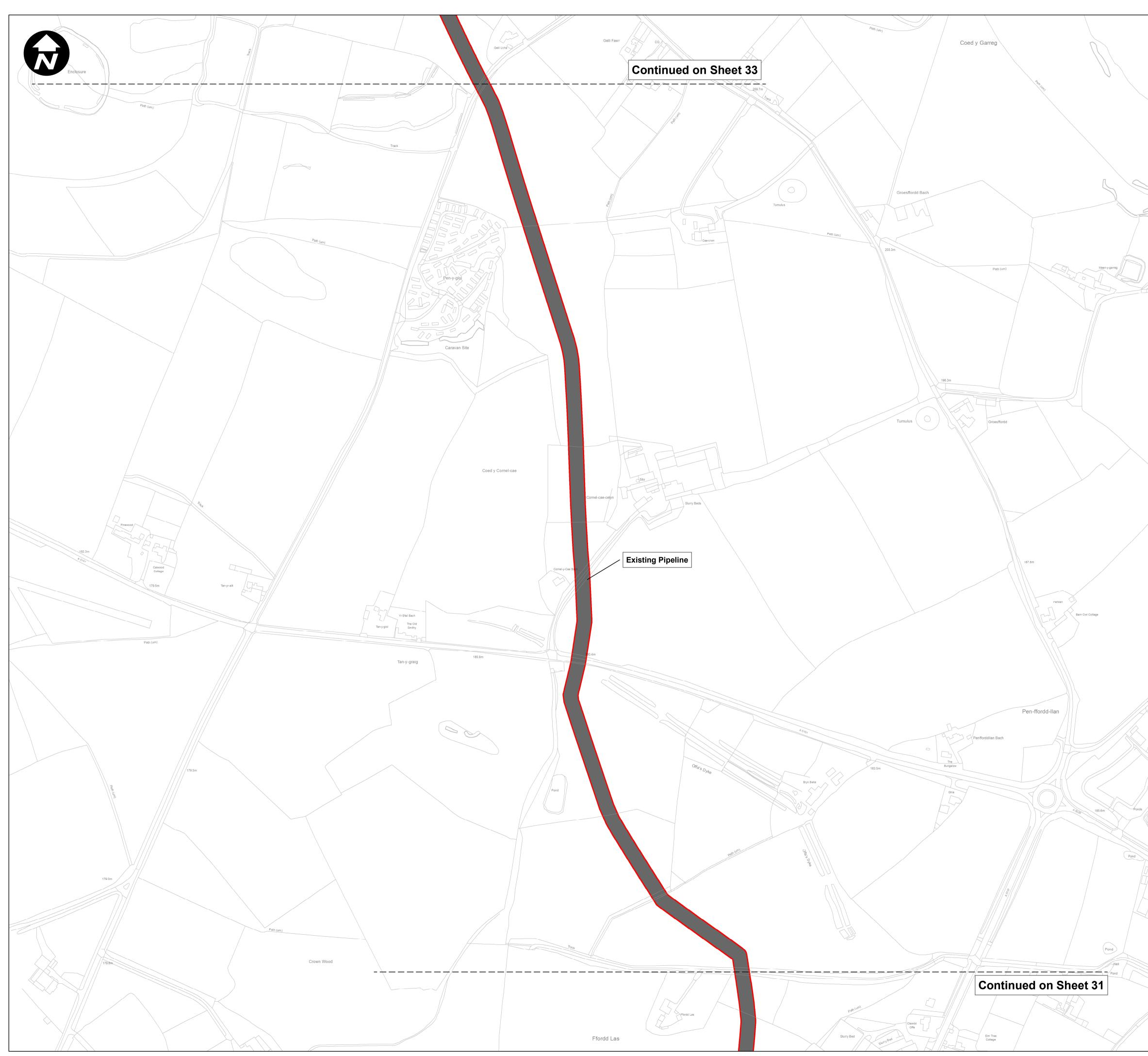
		statyn Service Layer Credits: C Crown Copyright and dr W W W W W W W	Archen Limits Vork No. 55A Vork No. 55B	Babell Block - Temporary I Compound - Temporary I Permanent A	Valve Station Logistics and Working Area	+ M53 A56 A51 hester 1:350,000
Continued						
on						
		H	RH	PT PT	VB VB	25/08/2023 26/06/2023
Sheet		F	RH	PT	VB	15/06/2023
28		E	NC	PT	VB	18/05/2023
		D	RH	PT	VB	28/04/2023
		С	NC	PT	VB	13/01/2023
	×	В	NC	PT	VB	13/01/2023
		A	NC	PT	VB	21/09/2022
$\mathbf{X}$		REVISION	DRAWN	CHECKED	APPROVED	DATE
		SCALE: 1	50 10			
	T	behalf of HM				
		Contains OS	data © Cro	wn Copyright	and databas	se right 2023
	Fron-Calcot	Hyl	Net	Nor	th V	Vest
G	Ruin		Net C	arbon eline D	Dioxi DCO	de
			KS PLAN PPLICAT REFE			
		DRAWING STAT			3MITTED AT D	
	181.2m		снескее	) APPR		
		SCALE @ A1 SI			/2022	
		1:2,5 drawing num		20/08	/2023	H
				-D.2.4-WI	P-Sheet 2	9



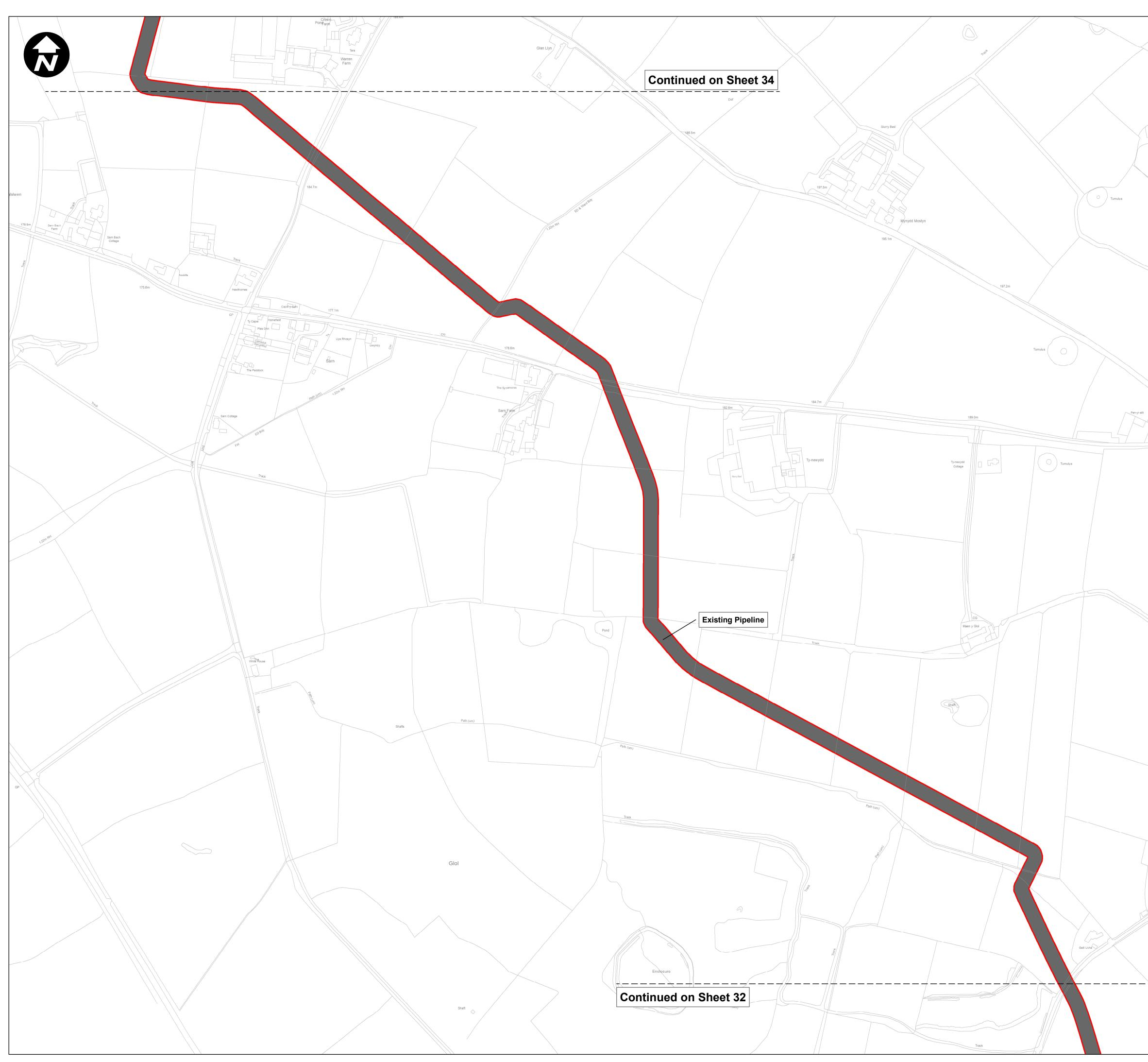
	( N C) F	Clwydian Range	Y Filint /Filint /Filint Cei Conn ConnahS (Shotto A494 Buckley	A5117 A41 ah / Quay A5116 m	x M53 A56 chester
	Service Layer Credits: Crown Copyright and			A55	:350,000
122m RH Pond		Order Limits			
	V V	Vork No. 55 -	Babell Block	Valve Station	
			- Temporary I	_ogistics and	
		Construction C			
			- Temporary	C	
	V	Vork No. 56 -	Permanent A	ccess	
	E	Existing Pipeli	ne		
/					
0					
		1	<b>I</b>		
	н	RH	PT	VB	25/08/2023
	G	RH	PT	VB	26/06/2023
Entry (um)	F	RH	PT	VB	15/06/2023
	E	NC	PT	VB	18/05/2023
	D C	RH NC	PT PT	VB VB	28/04/2023 13/01/2023
	В	NC	PT	VB	13/01/2023
$\times$	A	NC	PT	VB	21/09/2022
	-				
	REVISION	DRAWN	CHECKED	APPROVED	DATE
		,			
	0 5	50 10	0	200	
				<b>Me</b>	etres
	Mapping rep behalf of HN		permission of	f Ordnance S	Survey on
	Contains OS	5 data © Crov	wn Copyright	and databas	se right 2023
	Hyl	Net	Nor	th V	Vest
	PROJECT TITL	F			
			arbon	Dioxi	de
			eline D		-
			N REGUI		5(2)(j)
		PPLICA	FION DO	CUMEN	
			RENCE		
		TUS	NATION - SUE		EADLINE 7
	DRAWN	CHECKE	) APPR	OVED A	UTHORISED
	RH	P		VB	AV
	SCALE @ A1 S		DATE	/2022	
	1:2,		25/08	12023	Н
)					0
Workings (dis)			-D.2.4-WI	-Sneet 3	0
\/	J				



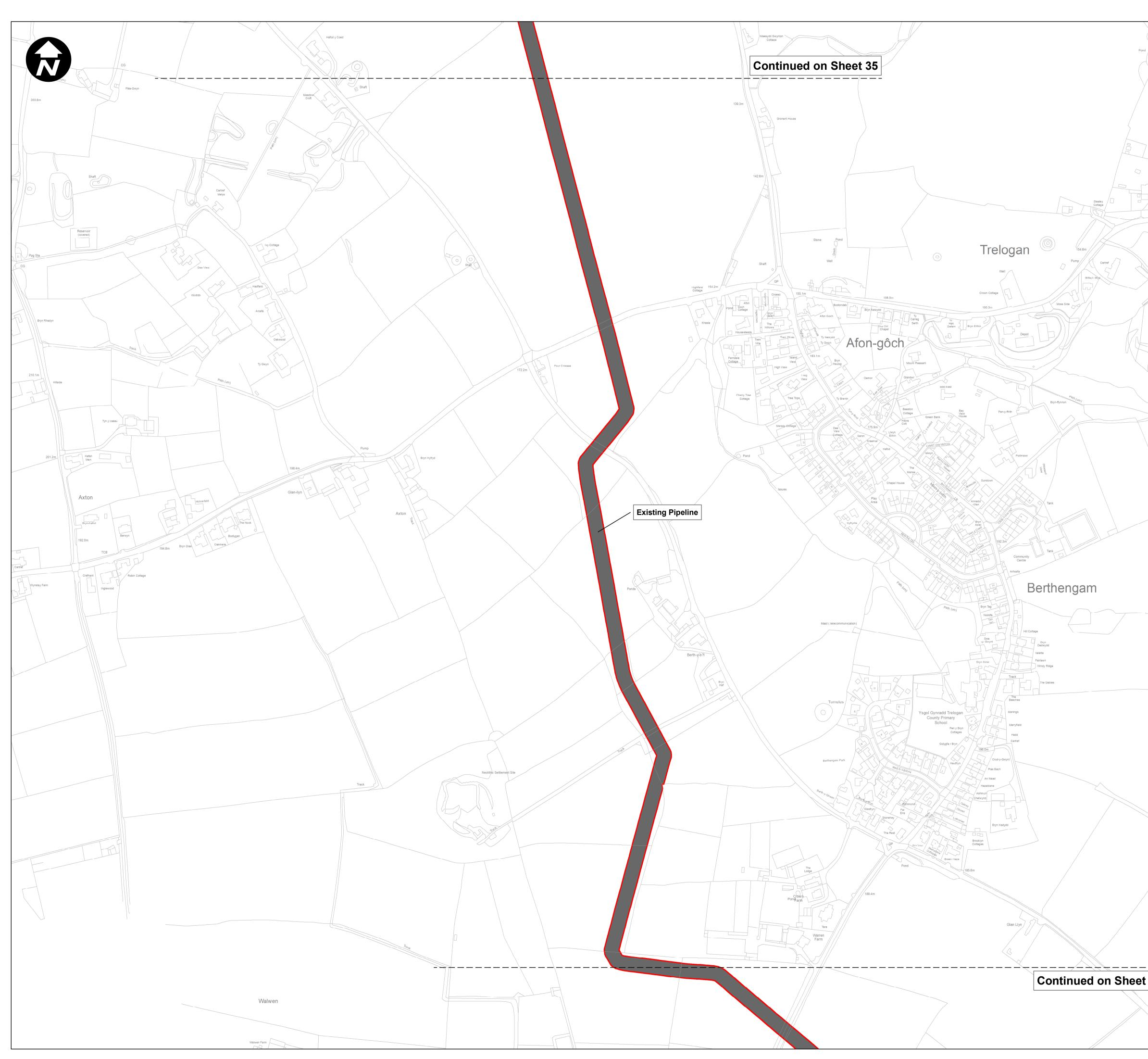
		V West Kirb	the second second second	A41 A561	62 A5300
	statyn	Ild Road	Heswall	Bebington	+
The Old Post Office	1	La Child	Neston	53	good .
Boyn Hydror 203.0m	A55	Treffynnon /Holywell	Y Eflint	A550 Elle Por	ismere
Shaft	Caerwys		Flint Cei Conn		M5 3
		40	Connah'S Shotto A494	Quay A5116	A56 A51
8.48 WM		Iwy dian ange	Bwde/ Buckley	XII	M V
	Crown Copyright and da			in A.	:350,000
	0	order Limits			
	E	xisting Pipeli	ne		
Shaft					
s	,				
Trees					
	н	RH	PT	VB	25/08/2023
	G	RH	PT	VB	26/06/2023
	F	RH	PT PT	VB VB	15/06/2023 18/05/2023
	D	RH	PT	VB	28/04/2023
use Cricket Ground	С	NC	PT	VB	13/01/2023
	В	NC	PT	VB	13/01/2023
	A	NC	PT	VB	21/09/2022
	REVISION	DRAWN	CHECKED	APPROVED	DATE
Depot Pen-y-parc			0	200	
		50 10	0	200 Me	etres
E	Mapping rep		permission of	f Ordnance S	urvey on
	behalf of HM		ND Converse	and databa-	e right 2022
A55		uaia ⊌ U[0\	wir Copyright	. สาม นสเสมสร	se right 2023
	Hyl	<b>Net</b>	Nor	th V	Vest
\P	PROJECT TITLE	E			
		Pipe	arbon eline D	Dioxi DCO	de
		KS PLAN PPLICAT REFE			
<b></b>	DRAWING STAT FINAL FOR		NATION - SUE	BMITTED AT D	EADLINE 7
	drawn RH	снескег РТ		oved a VB	UTHORISED AV
	scale@a1 si 1:2,5		date 25/08	/2023	REVISION H
	DRAWING NUM		-D.2 4-\\/I	<sup>2</sup> -Sheet 3	1
			<b>∠</b> . <u></u> <u></u> <u></u>		•



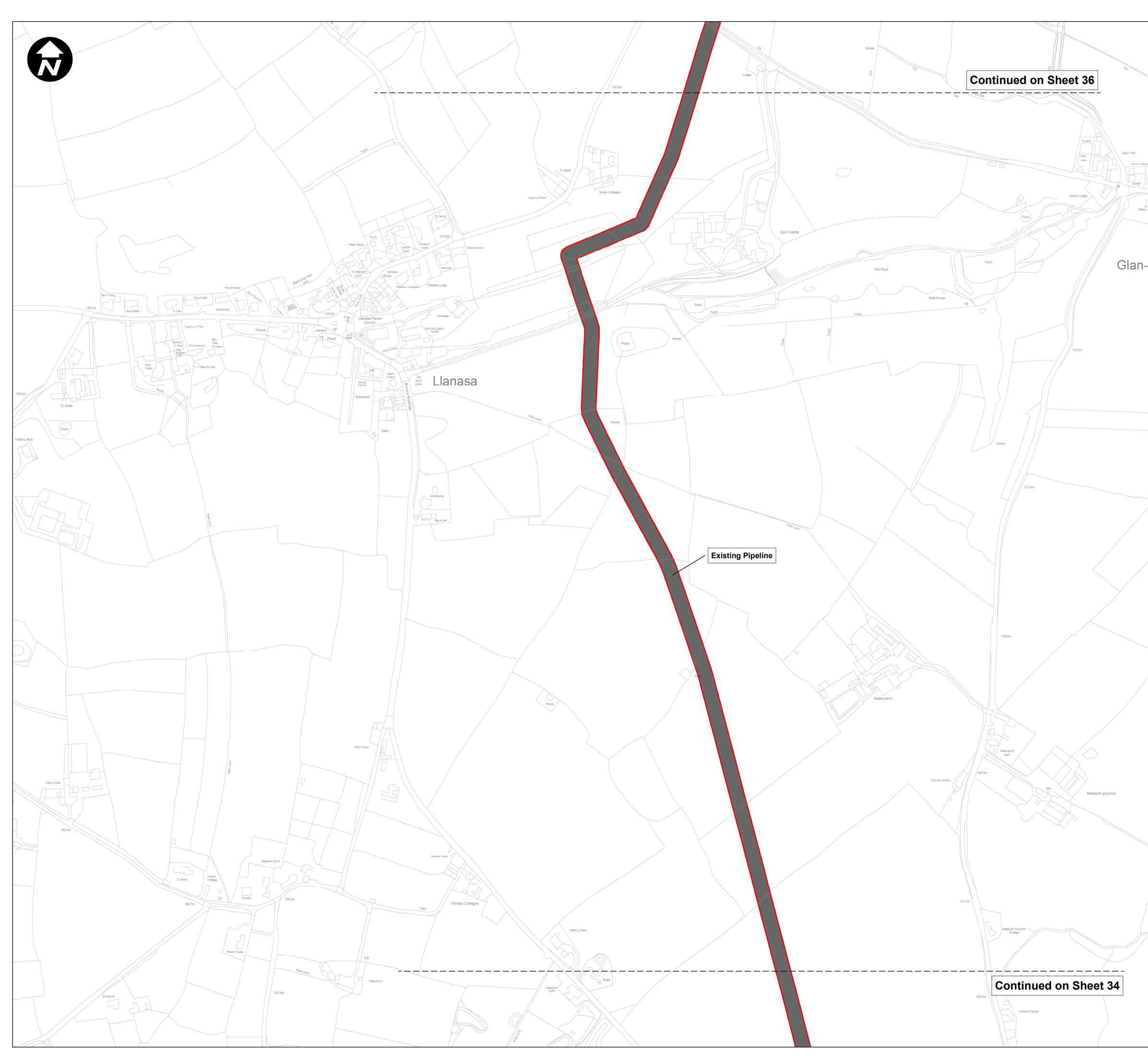
	Service Layer Credits: C Crown Copyright and d	Ling of the second seco	Filint Filint Cei Conn Corinah's O Shotte A494 Bwele/ Buckley	AS116	M53 A56 hester :350,000
Track		order Limits xisting Pipeli	ne		
	H	RH	PT PT	VB VB	25/08/2023 26/06/2023
	F	RH	PT	VB	15/06/2023
	E	NC	PT	VB	18/05/2023
I	D	RH	PT	VB	28/04/2023
	С	NC	PT	VB	13/01/2023
	В	NC	PT	VB	13/01/2023
/	Α	NC	PT	VB	21/09/2022
	REVISION	DRAWN	CHECKED	APPROVED	DATE
	SCALE: 1	:2,500			
	0 5	50 10	0	200 Me	etres
	behalf of HM Contains OS	SO data © Crov	wn Copyright	Ordnance S and databas	urvey on e right 2023
Misty Waters (PH)	PROJECT TITL	E		th V Dioxi	
			eline D	000	
184.1m 184.1m Dilwen Cae Lloc Riding School	DRAWING TITL WORI A	Pipe S PLAN PPLICA REFE	eline C	LATION & CUMEN D.2.4	5(2)(j)
184.1m	DRAWING TITL WORI Al	Pipe S PLAN PPLICA REFE	REGUI REGUI RENCE HEET 3	LATION & CUMEN D.2.4 2	5(2)(j) T
184.1m Dilwen Careenheys Careenheys A 5028 Careenheys Riding School	DRAWING TITLE WORI Al 197 197 DRAWING STAT FINAL FOR	Pipe S PLAN PPLICA REFE S	N REGUI FION DO RENCE HEET 32	LATION & CUMEN D.2.4 2 BMITTED AT D	5(2)(j) T
184.1m Dilwen Careenheys Careenheys A 5028 Careenheys Riding School	DRAWING TITL WORI Al	Pipe S PLAN PPLICA REFE	N REGUI	LATION & CUMEN D.2.4 2 BMITTED AT D	5(2)(j) T
184.1m Dilwen Cae Lloc Riding School	DRAWING TITLE WORK Al 197 DRAWING STAT FINAL FOR DRAWN RH SCALE @ A1 SI	Pipe S PLAN PPLICA REFE S TUS DCO EXAMIN CHECKEE PT	PIINE C	ATION & CUMEN D.2.4 2 MITTED AT D OVED AT VB	5(2)(j) T DEADLINE 7 UTHORISED AV REVISION
184.1m Dilwen Cae Lloc Riding School	DRAWING TITL WOR A DRAWING STAT FINAL FOR DRAWN RH	Pipe S PLAN PPLICAT REFE S DCO EXAMIN CHECKER PT	PIINE C N REGUI TION DC RENCE SHEET 32 NATION - SUE	ATION & CUMEN D.2.4 2 MITTED AT D OVED AT VB	5(2)(j) T DEADLINE 7 UTHORISED AV



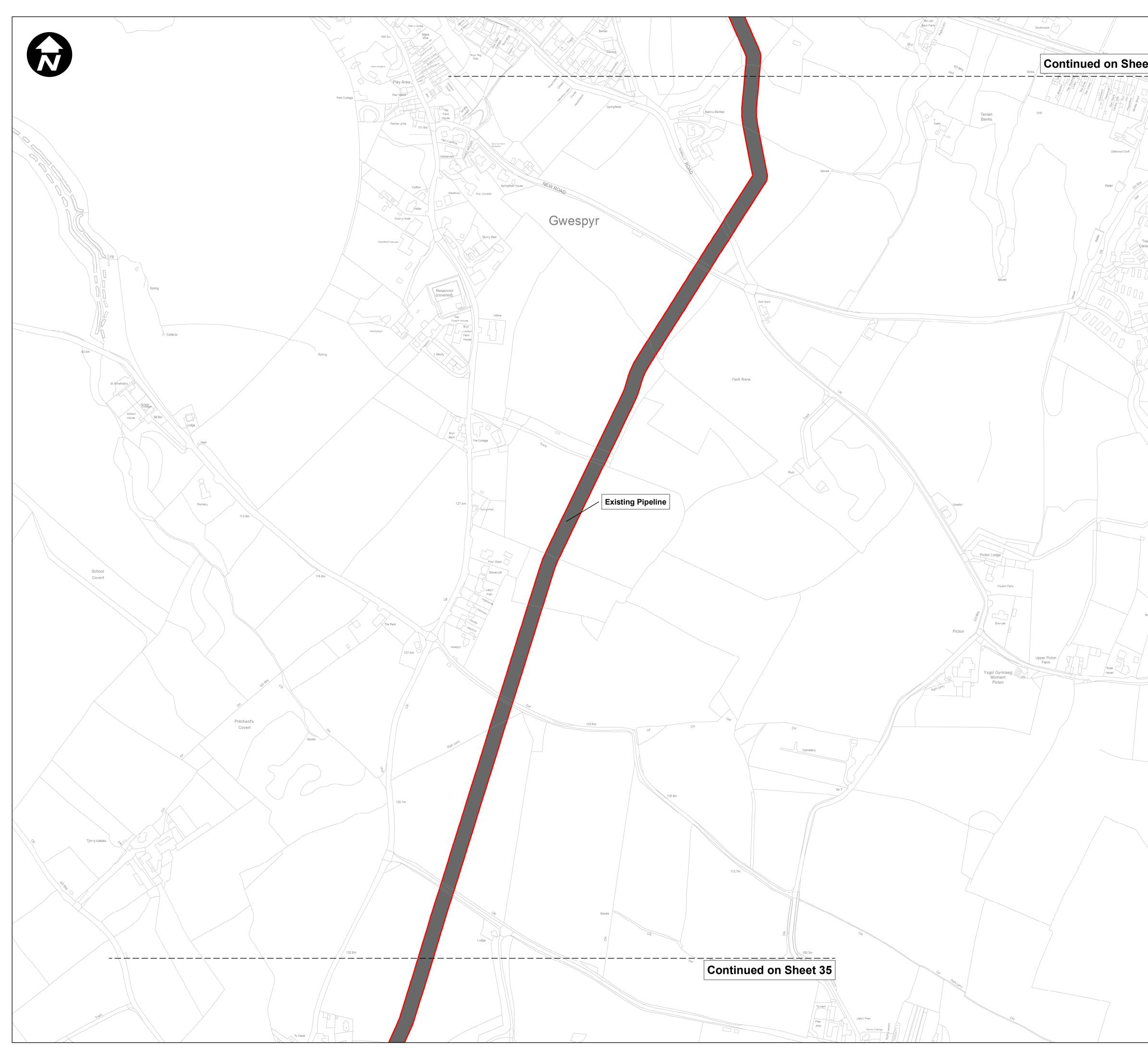
	h Channe		A552	AS	162
Bryn-digrif		West Kirb		A41 A561	A3500
Shafts	Statyn	the state of	Heswall	Bebington	+
The Retreat	A55	Treffyncon //Holywell	Neston	A550 Elle Por	esmereM
	Caerwys	All all	Y Fflint	A5117 A41	
	X	2-55	Cei Conn Connah'S	ah / JQuay A5116	
		Iwydian	A494 Bwde/		A56 A51 Chester
C Tumulus	Service Layer Credits: Crown Copyright and c	Contains OS data © latabase right 2020	Buckléy	A55	:350,000
		Drder Limits			
		Existing Pipeli	ne		
196.9m					
197.2m					
Achwyfan					
	Н	RH	PT	VB	25/08/2023
	G	RH	PT	VB	26/06/2023
	F	RH NC	PT PT	VB VB	15/06/2023 18/05/2023
	D	RH	PT	VB	28/04/2023
	С	NC	PT	VB	13/01/2023
	В	NC	PT	VB	13/01/2023
	A	NC	PT	VB	21/09/2022
liace	REVISION	DRAWN	CHECKED	APPROVED	DATE
	SCALE: 1	1:2,500			
200.6m	0 5	50 10	0	200	
					etres
	Mapping rep	produced by p	permission o	f Ordnance S	Survey on
			wn Copyright	and databas	se right 2023
Gar					
	Hvl	Net	Nor	th V	Vest
205.7m	PROJECT TITL		l	Diavi	<b>- </b> -
	Ну	Net C			ae
Track		_	eline <b>E</b>		
Gelii Fam	DRAWING TITL	<sup>⊾</sup> KS PLAN	N REGUI	ATION	5(2)(j)
Gelli		PPLICA	FION DC	CUMEN	
211.8m			RENCE		
	DRAWING STA	TUS			
Gelli Fawr	FINAL FOR		NATION - SUE	BMITTED AT D	DEADLINE 7
	drawn RH	CHECKED PT		oved a VB	UTHORISED
	SCALE @ A1 S		DATE		REVISION
	1:2,5		25/08	/2023	H
					2
		N070007	-∪.∠.4-VVI	Sneet 3	່ວ
N //	<u> </u>				



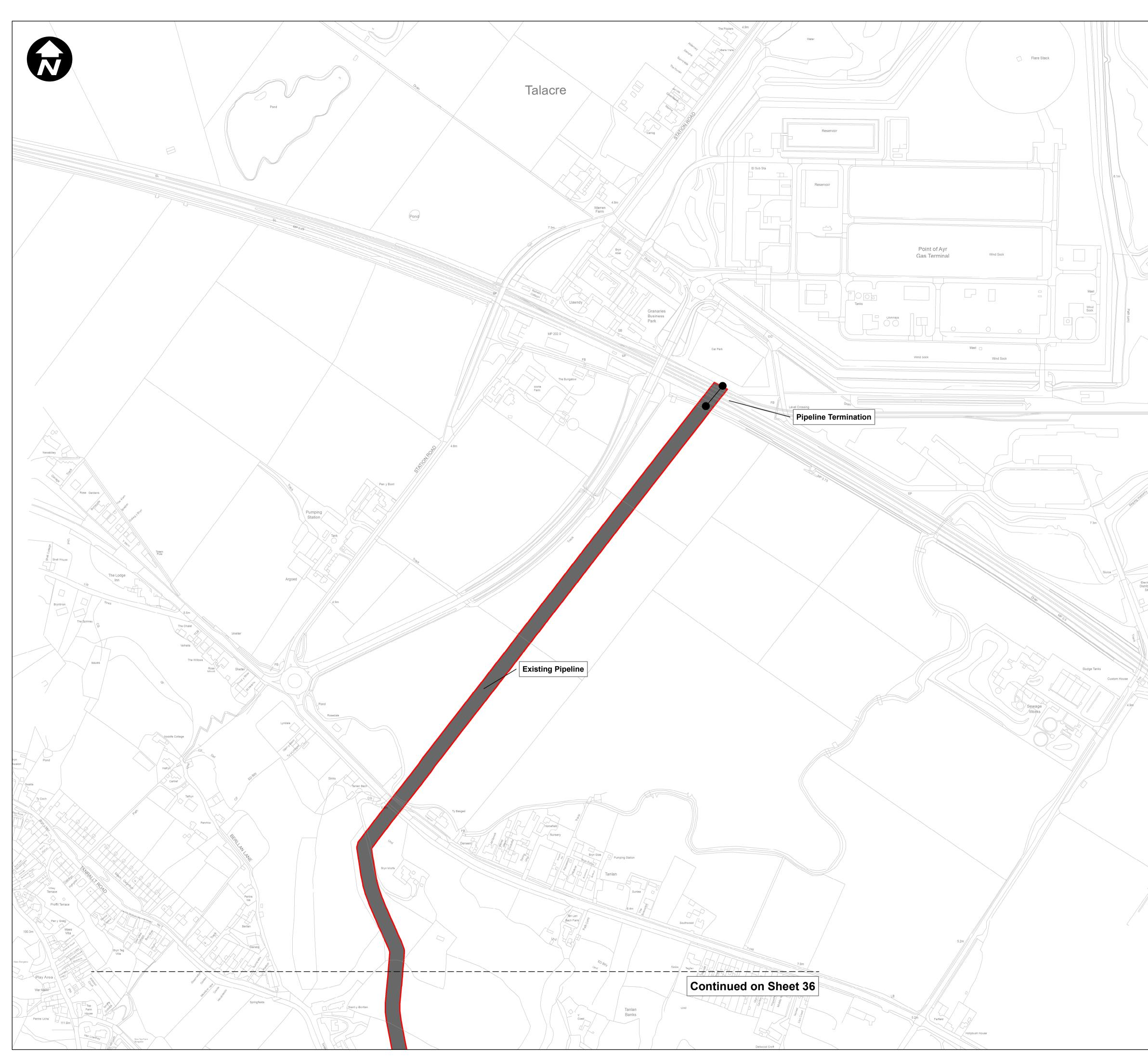
Pond C Shaft Trelogan Hall 142.8m White Horse Farm Phth Cottage Phth Cottage	statyn A55 Caerwys Service Layer Credits: C Crown Copyright and d	Trefymon /Holywell	Heswall Neston Film Cei Coma Connah'S Shotto A494 Buckley	A550 Elles Port A5117 A41 July Outay A5116 n	2 A 5300 + M53 A51 hester : 350,000
Path (um)					
	Н	RH	PT	VB	25/08/2023
	G	RH	PT	VB	26/06/2023
	F	RH	PT	VB	15/06/2023
	E	NC	PT	VB	18/05/2023
	D	RH	PT	VB	28/04/2023
	С	NC	PT	VB	13/01/2023
	B	NC	PT	VB	13/01/2023
	A	NC	PT	VB	21/09/2022
	REVISION	DRAWN	CHECKED	APPROVED	DATE
	05 Mapping rep behalf of HM	roduced by p	permission of	200 Me Ordnance S and databas	
	PROJECT TITLE Hy	Net C		Dioxi	
	AI DRAWING STAT	KS PLAN PPLICAT REFE S	FION DO RENCE HEET 34		T
	DRAWN				JTHORISED
et 33	RH scale@a1 si 1:2,5	PT ze		VB	AV REVISION H
188.5m	drawing num		-D.2.4-WF	P-Sheet 3	4



7	_				XLAN
	<b>A</b> h Channe	o west Kirb	A PART I HI	A41 A561	62 A5300
	statyn ()	ild Road	Heswall	Bebington	+
		the the co	M	53	fond
	A55	Treffynnon //Holywell	Neston	A550 Elle Por	smere M
\$*	Caerwys	NY	Y Filint	XX	
Path (Grp)	S.		Cei Conn. Connah'S	A5117 A41 ah/ Ouay A5116	M53
		- Las	A494	n All	A56 A51
	A C R	lwydian ange	Bwd e Buckley	AT.	N.Y.
ottage + + + + + + + + + + + + + + + + + + +	Service Layer Credits: ( Crown Copyright and d			A55	:350,000
	<b></b> o	order Limits			
Glan yr Afon Terrace		xisting Pipeli	ne		
anks Swn y Dwr					
n-yr-afon					
<b>y</b>					
	-				
	-				
	-				
Issues	н	RH	PT	VB	25/08/2023
	G	RH	PT	VB	26/06/2023
	F	RH	PT	VB	15/06/2023
	E	NC	PT	VB	18/05/2023
	D	RH	PT	VB	28/04/2023
	С	NC	PT	VB	13/01/2023
	В	NC	PT	VB	13/01/2023
	A	NC	PT	VB	21/09/2022
	REVISION	DRAWN	CHECKED	APPROVED	DATE
	SCALE: 1		CHECKED		
	0 5	50 10	0	200	
				Me Me	etres
	Mapping rep		permission of	<sup>f</sup> Ordnance S	Survey on
	behalf of HM	SO			
	Contains OS	data © Crov	wn Copyright	and databas	se right 2023
				_	
	Hv	<b>Net</b>	Nor	th V	Vest
	PROJECT TITLI	E			
	l Hy	Net C	arbon	Dioxi	de
		Pipe	eline C	000	
		-			
			N REGUI	ATION	5(2)(j)
		PPLICA	FION DO	CUMEN	
		5	SHEET 3	J	
	DRAWING STAT		NATION - SUE		DEADLINE 7
	DRAWN RH	СНЕСКЕС		oved a VB	UTHORISED AV
	SCALE @ A1 SI		DATE	I	REVISION
	1:2,500		25/08/2023		Н
	Е	N070007	-D.2.4-WI	P-Sheet 3	5



		West-Kirb	A552	A41 A561	62 A5300
37	statyn	A Lain	Heswall	Bebington	+
	A55	Treffynnon //Holywell	Neston	A550 Elle Por	smere
LB	Caerwys		Y Fflint	A5117 A41	M53
			Cei Conn Connah'S () Shotto	n A5116	A56 A51
	1-1 e1	wydian	Bwde Buckley	C C	hester
	Service Layer Credits: C Crown Copyright and da	ontains OS data ©		A55	:350,00
	0	rder Limits			
	E:	kisting Pipeli	ne		
		0			
	H	RH	PT	VB	25/08/2023
Track	G F	RH RH	PT PT	VB VB	26/06/2023 15/06/2023
	E	NC	PT	VB	18/05/2023
	D	RH	PT	VB	28/04/2023
	С	NC	PT	VB	13/01/2023
	В	NC	PT	VB	13/01/2023
	А	NC	PT	VB	21/09/2022
	REVISION	DRAWN	CHECKED	APPROVED	DATE
LB	SCALE: 1	:2,500			,
	0 5	0 10	Λ	200	
			J		etres
	Mapping rep		permission of	f Ordnance S	urvey on
	behalf of HM		-		
	Contains OS	data © Crov	wn Copyright	and databas	se right 202
				<b>1</b> L	
′	Hyl	ver	ΙΝΟΓ		ves
	PROJECT TITLE				
			arbon	Dioxi	de
			eline C		
	DRAWING TITLE				
Well					
	Al		RENCE	CUMEN D.2.4	I
			SHEET 3		
	DRAWING STAT		NATION - SUE	BMITTED AT D	EADLINE 7
	DRAWN				UTHORISED
	RH	P1		VB	AV
	scale @ a1 siz 1:2,5		date 25/08	/2023	revision H
			20/00	, _ 0 _ 0	ļ "'
			-D.2 4-\//	P-Sheet 3	6
				2.10010	-



	Channe	- West Kirt	y A552	A41 A561	32 A5300
	statyn V	lid Road	Heswall	Bebington	+
	A55 Caerwys	Treffynion /Flolywell	Neston Y Filint	The	smere M
			Cei Conn Connah S O Shotto A494	n Al	M53 A56 hester
	Service Layer Credits: ( Crown Copyright and d		Bwde/ Buckley	A55	:350,000
Sec.	c	order Limits			
		xisting Pipeli ipeline Termir			
9.1m					
Mud NT	Н	RH	PT	VB	25/08/2023
Sluice	G	RH	PT	VB	26/06/2023
Mud	F	RH	PT	VB	15/06/2023
Mud	E	NC	PT	VB	18/05/2023
	D	RH	PT	VB	28/04/2023
tricity ibution Site	C B	NC NC	PT PT	VB VB	13/01/2023
	A	NC	PT	VB	13/01/2023 21/09/2022
Mud	REVISION	DRAWN	CHECKED	APPROVED	DATE
		:2,500 50 10	0	200	
Sluice			0		etres
	Mapping rep behalf of HM		permission of	f Ordnance S	urvey on
Sinks	Contains OS	data © Crov	wn Copyright	and databas	e right 2023
	Hyl	<b>Vet</b>	Nor	th V	Vest
	PROJECT TITL				
	Ну		arbon eline D	Dioxi DCO	de
z <sup>e</sup>		KS PLAN PPLICA REFE			
	DRAWING STAT FINAL FOR	TUS		BMITTED AT D	DEADLINE 7
	drawn RH	снеске		oved a	UTHORISED AV
	SCALE @ A1 SI 1:2,5	ZE	DATE	/2023	REVISION
	DRAWING NUM	BER			
	E	N070007	-D.2.4-WI	P-Sheet 3	7